
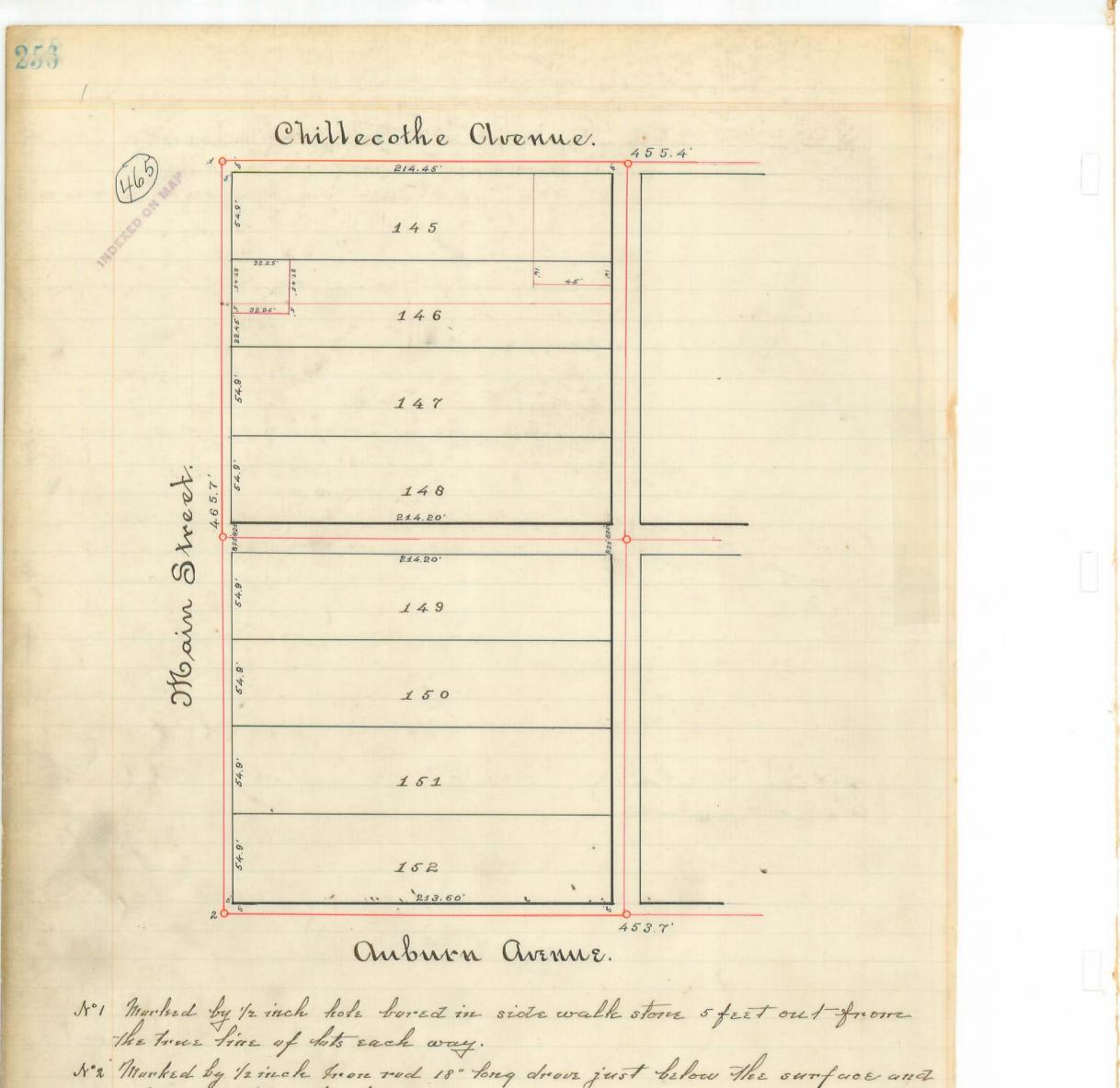


The Inving Place delettion to Bellefontance Ohio.

253

Surveyor's Certificate: I the undersigned Surveyor do hereby certify thatthe annexed plat is a true and accurate representation of Irding Place dat-- dition as surveyed and laid out by me on the 14" and 20" Days of June, 1900, and that the following is an accurate description of the same, Commencing at a stone monument in the cast line of Mad River St. and 90 feel N. of the continual= -ion of the N. Time of Palmer Cladition : Thence S. 87°6. 220 feet to a stone monument : Thence S. 3° W. 68 feet to a stone monument: Thence A. 81° 9'E. and with Rausenberger's N. Time to a point being 20' & of the center at right angles of Park dvenue : Thence N. 3. E. and parallel and 20' 6. of the center of Park adenue to a stone monument and in fine with a.b. ariot Raws - ouberger's N.W. line : thenee N. 60'2° E. To a stone moment at &. The extreme &. corner of said addition : Thence St. 44. 33' N. 281.16 feel To a stone mountment and at The S.E. corner of Ittaria Routhanel's tract : Thence N. 87° W 479.16 feet to a stone mountent and in The E. Time of Itlad Fiver St. and at Itlaria Rathmet's S.W. corner : Thence S. 3° W. and with the E. Time of Illact River St to The beginning, containing 9.73 deres. dit streets and alleys are parallel with or at right angles to mader Trider St. excepting the south alley extending from Park ave. to center diley and have their respective distances marked in feet and venths on line thereof. all intersections of streets and boundary lines are marked by stone monuments or iron pins as shown on the annexed plat and all angles are marked in degrees and minutes. I hereby subscribe my rame This 31" day of July d. D. 1900. Wilbur Cl. Ginn Surveyor.







Speet out from bed times each way. Nº 3 Not shown an annexed plat is 453.4' feed east of N° 2 and is also marked with an inor pin 5' out from box times each way, it is also marked with a drill mark in SIV. store in time with south line and s' east. all times surveyed anound this Block and 5' outside of tox times. Not Marked with quide states at time of lot and corner. S' Marked with quide states at time of lot and corner. She above flats represents but half of the survey which was performed to Establish the fines to be the out of the survey which was performed to Establish the fines to be the out with and corner to be acomptish the dives to be the survey which was performed to Establish the fines to be the centre fines of Main & Mad River Streets were established North and south also. Chillicathe and Habard Hoennes were established Eastand West all in time with the regular established movements of the Incorporation. There offset times were made to within offset of the lat times around the enter block. The measure ment there made was distributed proportion al across the theck.

257Surveyors Vertificate Bellefontaine Ohio Nov 18.93. I the undersigned Surveyor do hereby Certify that - the anneved plat is a true and correct representation of a survey as made by Me in the incomponated withage of Bellefontaine Ohio, and is a connect rendering according to the laws of the division of The lots located and bounded by the streets and Avenues given on the plat. That in order to tocate the premises described in a deed of General waranty made by G. W. Emerson administrator of the estate of Many Hulkiger to-Phillip H. heidigh and Geo C. heidigh, made on the 12th day of March A.D. 1892. Recorded March 30the 1892. Volume 49. Page 351. Logare Co Records. Which said deed describes the north 1/2 of tot Nº 146 in said village and also describes a portion from the south 1/2 accupied and covered by a brick building and frame addition there to one said to Nº 146. after making a careful measurement of the entire block of lots and dividing some in proportion to the original divisions marked on plat, I found that the north half of tok Nº 146 is en titled to Swenty seven and forly five hundred the feet front. by the length which is about For Hundred and fourleen and thirty three hundredths. feet. The building described in -the foregoing described deed to Phillip H. Seidigh and Geo 6. Deidigh, extends over on the South half of said lot five feet wide North and south, by Thirty Doo and Swenly Five Hundredths feet in length, this measurement made to the outside of the frame weather boarding on the east side of the building the projecting eaves of The building extending Eight inches farther East upon completion of this measurement the ofor Brich building and frame addition were form down and anew brick building supplying the same place erected. Nilbur A. Ginn County Surveyor

James F Fisher. 6. Storer, 6. Moure Asisting as Chainmere Hagmere &.



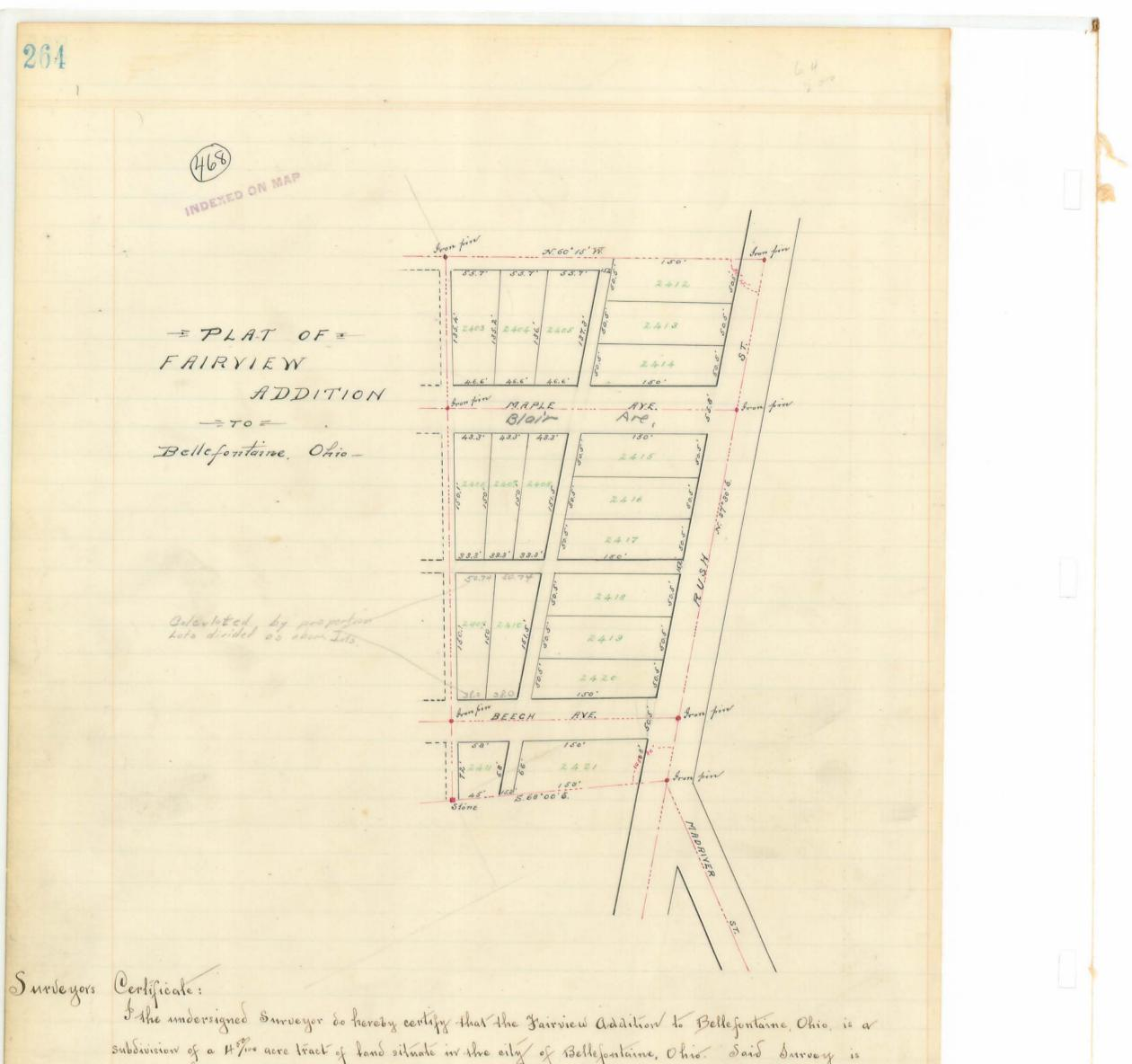
260 N. Stone stone stine 1.54 34.52 Chs. 1000 6.09 Survey of Track of Land for Philip Detrick =in/= Harrison Township-Philip Detrich. Being The S.W. 1/4 of Sec. 22, T. 3. R 14 -Surveyed 1898 25.34 59.40 1/2 34.17 (PEED) 37.17 stone -1.54 chains 18. G. & SI: L. I hereby certify that the above represents a survey as made by me in 1898, for Philip Detrick, The corner stones were found from sartier survey verified and the dividing the as desired. James F. Fisher, Depoty Co. Sund. A. Detrich Charin men



262 467 Survey made March 12th 1894 for James H. Snapp Bennett Snapp and Geo. C. Wolfinger. Section 24 Your. 3. Range 14. Harrison Younship Logan Co, Ohio~ C D. T. Harris Heirs of Mittie 6 Spellman B. Porker. A.H. Harris. M.B 5.86°26'E. 40.83 ch. D 24 Description of Corner at D James H. Snapp Bennett Snapp. - 1/2 hinks s. 86° 25' 6. 40 73 HALF SECTION 40.83 Chy D MS CRULEY Centre Line of Picke -8940 Geo. C. Wolfinger. E A Witnesses 32 Monuments: A = Stone Granite Boulder = Ywo boulders, one on top of other - not marked -B = Stone Sandstone - 6. end coping N.E. corner. 38/2 l. S.E. Corner 38/2 l. Set on broken tile. C = Stone, White Boulder _ marked with cross on top. D Stone, M/2 & S. of a time stone corner, cross marked on top. & Stone, Boulder 5" x 6" x18" White Oak 5 l. S. on Line a Shone, Sime, 5"× 6"× 18" To Stone Sime 8" × 12" × 24"

C. Slover } Charmonen.

Willing A. Sinn, Sure Logan Co

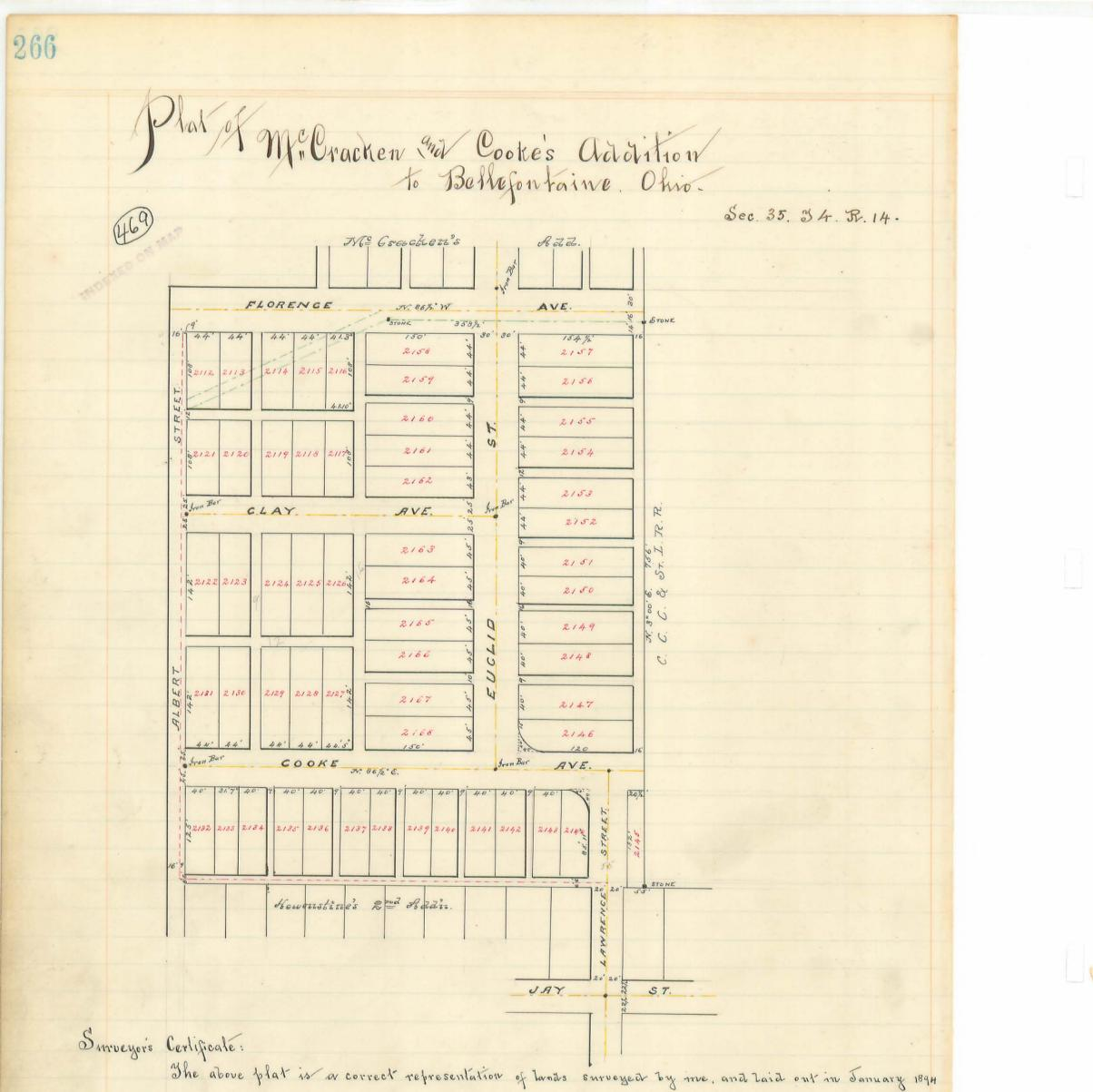


I the undersigned Surveyor to hereby centify that the Fairview addition to Bellefontaine. Ohio, is a subdivision of a Home acre tract of land situate in the eity of Bellefontaine, Ohio. Said Survey is Monumented as shown on above plat. which is a correct representation of the land, as plasted for the owners J.M. and E.M. Hamilton.

Wilbur H. Ginn Surre: Legon Co

Chain men James F. Fisher Chas. a. Moore

Surveyed. april 1899-




She above plat is a correct representation of lands surveyed by nove, and Laid out in January 1894 for the owners, Jas. E.M. Cracken, Thos. J. Cooke and Orrin L.D. Cooke, same being in Sec 35. Jown 4. Range 14 Lake Township, Logan Co. Ohio, round inon bar's about & feet long were driven where noted on plat-H.C.Moore, Surveyor-

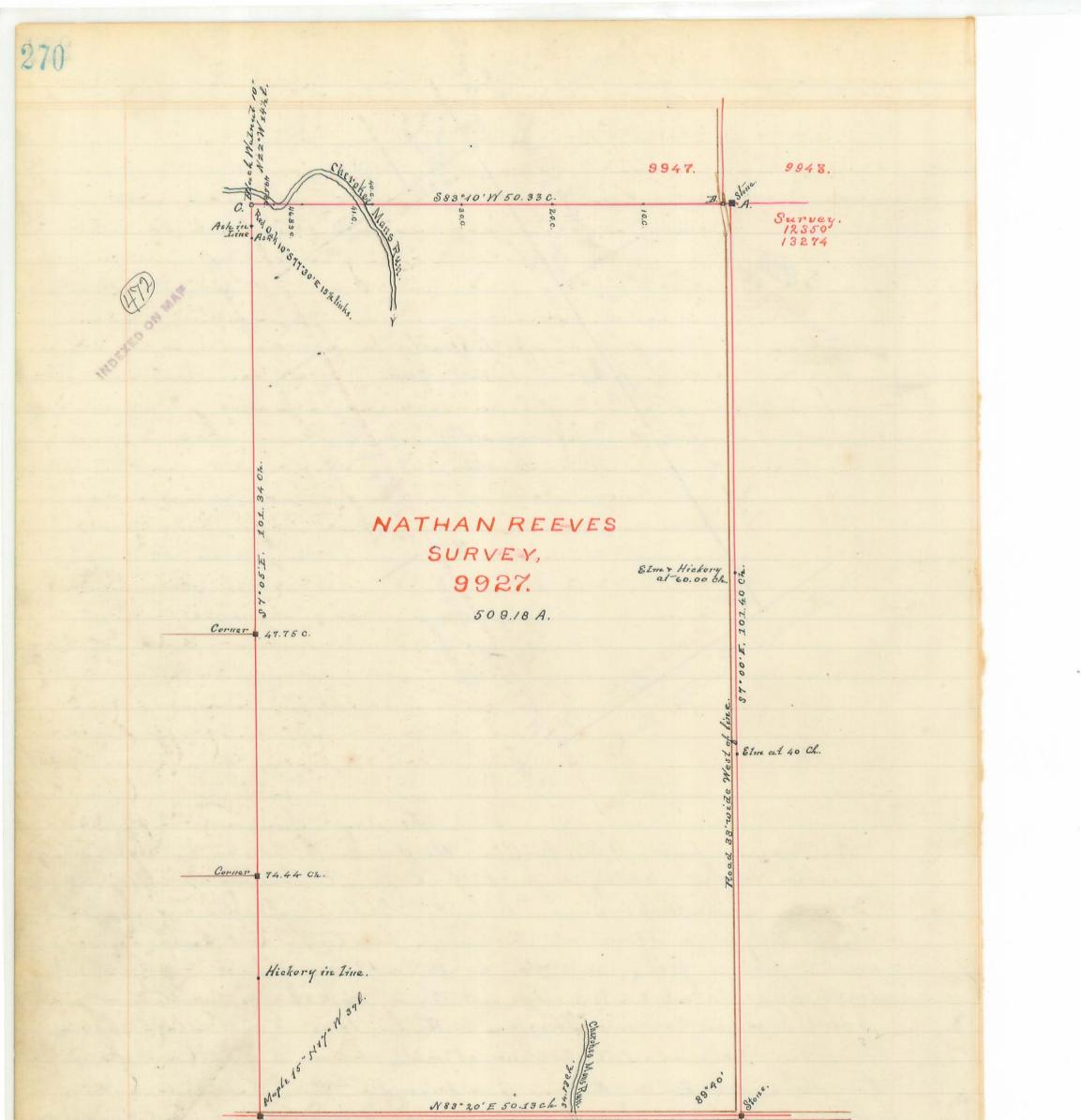
W.A. Ginn. County Surveyor-

263 Survey for J.K Elder V. 111. Surveys - 10503 + \$12311 12878 (TO S. 8 2 * 15 W 24.63 c K. N. 82 * 15'E. 17.63ch. 4.18d. Survey 10503. {12311 {12878} N.82-15'E. c - Linne Stone monent. " 6"x8" x24". Lane - c-j- is 45 frits wide throughout. d - Lime Stone monument. f-9 - is 3.18 chains. 6" x 8" x 24". & - Linne Stone monument. 9 - h - is 7.43 chains. 6" X 8" X 24". f - Lime Stone monument. points à +6 in center Huntsville + Roundhead Pite. 6"x 8" x 2 4". In - Linne Stone monument. 6"x 8" x 24". i - Linne Stone monument. 6" x 8" x 24". j - Linne Stone monument. 6" x 8" x 24", Witter a. Ginn County Surveyor. Arthur Remich Chainmen. Jess Bennett

January - 1900. Scale 4 chains to dinch.



269John W Color Rnown as the Thomas L. Painteir M. 23 1/ W 26,86 Asiday August 24 Surveyed for A. H. Willis the farm Known as the "ll ustin farm " being a part of O. V. M. Survey No Township, Logan bounty as per the above Chio, at Thomas L, Painters - Haines pike, and the South East line of Said Survey, There N. E. line N 33/4 W, 26.86 chains Corner; Thener with his line N 56° 50' 8, 61.20 chains, John Dolaris Dolan's Eastern corner at 4923 chains, to a Stom the robo an the north side of a Sugar free three feet in diameter, Thence S, 331/4 2, along the lines of Lo, J, West & John W. Coles land, Do' chains to the center of the Haines Pike and in Said Survey line, and there planted a Stone in presence of John W. Cole, J. He. Willis, Wilber Reams, John Hudson, C. M. Hudson Dolan West and others. Thener with Said Survey lin and pike S. 55 50 W. 34.61 chains to a Stone, comes between Those W? Thaines & John N. Haines; Then a again with Sail Survey line and pike S. 56 25 W. 26.57 chains to the place of biginning, Containing 1622 acres, this burney was made for the purpose of Establishing the lines and corners, and obtaining the 21 get area of the Said "Austin Jarm", for J. He. Willer. By Her & Moose, Deputy Ou. Surveyor John Hudson 3 6,6, Wilber A. Ginn Co, Swagers Logan bo Ohio



.I. E Stone. Stron pipe Sur DESCRIPTION. 14" N.E.Cor 883.10.W. Survey 9927 6 101.08 OF ST W.EZmr. 5 Y = 00 'E. M.H. ME Cormack Survey made Och 20-1881. W. A. Ginn Monumenting " Nov-6-1895. J.00 Hoadas - 2 So 35 (su page \$20)


Belle fontaine Ohio November 26th 1895. Office of County Surveyor, I. The undersigned surveyor for the County of bogan, State of Ohio, hereby certifies to the Removementing & marking of the N.E. Con of Nathan Revers Survey 9927. The N.W. Corner of J. Galloway Survey 12350 and 13274. Also The survey Corner between Geo Clark Survey 9948 S.W. Corner. and George Clark Survey 9947 S.E. Corner. N.E. Cor. V.M. D9927 Description. One Examination upon the ground I found the hickory named in original Survey notes Standing but dead, The black Oak dead, (now down) almost decayed, a second hickory taken later, dead and decayed. after taking the angles of the witnesses Amade Search for the corner and found 10 inches under the surface a state of Red Oak 12 inches of the point of which was will preserved, measured 1612 feel wast and found stake as described in the Road Survey, made to establish the Road on the west side of Survey line 9924. by S. A. Buchanan CoSurveyor. Monumented the foint first described with a Bellefonlaine quarry lime Stone, 14 x 14 inches square on top and 30" deep planted about 1 good below the surface of the ground, Witnessed by. (1.) Water Etra 36 I.d. \$60°45'W 14 feet and winched (Non) Water Elm 40 J.d. S1° 28'E. 58 feet and 8 inches also by Nº 3) Bur Oalo &. I. d. \$68.00' & 14 feet and ginches. From pipe on Mitine 3 feet long. 11/2 inches in diamiter. Ran the East time of Survey 9927. from it I tunned the angle 90° 10' from Eto 6. and established corner between Surveys 994 7 49948 Eighty (80) finkes distant on line, A. C. Monumented with an from pife fifty eight (58) inches long, witnessed by a Waler Elm 36 I. d. South two (2) feet and seven (4) inches all measurements of witnessess are made to the centre of the three motches. A. B. S 83° 10'N. 80 finkes passing from pipe and 16/2 feet, and ending 2 gh yin Northof 36" Water Chur. Angle A.E. C. 90° 10' A. 6 183°10' N. 50.33 ch passing hickory 6 J. ch. N2,00 ah 10 ch Red Oak 12 J.d. S.122 at 20. Ch. Tronwood 6. I.d. I 36 links at 30 ch, Sycamore line tree at 33.93 Ch. Rignut hickory 14 J.d. S16 hintes at 40. Ch

27

ad 46.33 ch and heaving it at about 49. yo ch Thence to corner Wik Red Oak 10 I.d. Syn 30'E 15 1/2 hicks and a black walnut 10 I.d. Nan W 141/2 links. The original corners a buckeys unce 6.D. small ash in run. Thence Sy 05'East 101.34 ch. Jussing line tree 1/2. 2.1/2. V 89 ch. passing alles corners 1 at 47.75 ch 1 at 74. 44 ch. Ohence to corner at 101.34 ch. This Witnessed by Mafele 15 I.d. N 17 W 39 th. Original corner Swamp Ash, Thence with road D.E. N 83'20'E 50.13 ch to a stone, sorner, crossing same run as E.M. by ne described at 34.13 ch. Thence A 70 00'W 101.40 ch faces ing lehm line tree at 40 ch tola & Hickory at 60 ch to the NE.Con and place of trginning, The Itor Survey Mude by M.H. Mel onu ack Co Survey boyan leo O. Ex The N.E. Corner asdescribed, Monumented and witnessed by Me in The frescores of Thomas-Dunn. Daries Hughs- G.G. Morriss Eggen Kulon. W. Ashim, Willur Heimin Co. Survey or.

crossing Cherokee Mans Run at HI chainss. Entering the run

273 636.6 (473) Part of Survey_ 9972 Belle Centre, Logan Co, Ohio 1 188 A TBreor . 311.6 From Par 9 01 A. 525' fron Pin on lin Ditor. Stewart 34 Thennedy Jorrance. Sur Storres Black + x 24" Side by Side Bellefontaine, O. Co. Curryon Office 1898. The above is, a comet upresentation of a parel of land as surveyed by me as monumented as shown on above plat. "Wilburg Alime Cg Junyon



Bellefontaine Ohio : December. 11" 1899.

I, the undersigned Surveyor, do certify that the annexed plat is a correct representation of a tract of land, formerly belonging to Isaac Rectuck, and surveyed and divided into three equal tracts of 55.05 dcres each : the tract farthest North is for James L. Roebuck, the center tract for William D. Roebuck and the tract South for Abner G. Roebuck

Said tracts are marked as follows !

Stone C. was planted by me and placed in trie write stone B,

1 1 10

Stone P, and Sron Pin O.

274

Stone, E. was planted at the S.W. corner of the A. tract .

Stone, F. " " " " " . Center ".

Stone H. . . . S.E. . of Survey 9987 + The S.W. corner of 99881

Stone I. " " . S. W. " short strip of land tying south of 9988 and in Survey 9971. witnessed 8" Swamp ash N. 27°E. 26 links : 10" Hickory S.E. 23'4 friks.

Sron Pin - J. at the S.E. corner of tract to South and in County Boad ; writness 5" Soft Maple N. 73" 30'E. 47/2 tintes. ; 5" Soft Maple, S. 77" 30'E.

Stone Is - in road and in Survey Line in fine with Stones G, H, and I

Iron Pin-111 - at the 11.6. corner of abner Rost- uctes land; S.E. corner of We Rosbuck's land tin tree with points 0, 11, + 11.

gron Pin - 11 - at the M.E. corner of W. Roebuck's land and. S.E. corner of Jas. L. Roebucks land. witnessed 15" Oak S.W. 117 tinks.

Gron Pin-O - at the 11.E. corner of Jas. L. Roebuck's Sand and S.E. corner of Marion Wing's Sand. and in time with points B, C+P.


Stone - P- in fine with points O, C+ B. and in Survey fine between Surveys 9987 and 9986.

Wilbur a. Ginn,

Hat. Roebuck. Chainmen. Chainmen.

County Surveyor.

Clarence Mitter, Harker & Flagman.



275 474 INDEXED OF Stone, A. Survey and Division of the Isaac Roebuck Land, 111 Richland Younship, Logan County Ohio. December, 1899. Stone, P. 11. 500%. gron Pin, O Stone, B. 6.880 K. Stone, C. NT912 E 32.25 CK. 0'10' 38.20 d. 16.85 d. James I. Roebuck 55.05 a. gron Pin, R. Stone E. 48 76 CA. 1656 ch N 79ª 16 E 32.20 ch. SURVEY 9987 19.94a. William D. Roebuck. 35.11d. SURVEY 9988. 55.05 d. Stone F. 20.47 ch Sron Pin. M. 78: 79: 15 E. 32.15 52.62 ch. douer G. Reebuch. 18.23 d. 2644d. 55.05 d. Stonett. 123.00 Stonett. 123.00 Stonett. SURVEY, 9971. 10.38 a. Store I. 2550 ch. Store I. 2550 ch. Store I. 7- 90. 1 28471 32.11 ch. 5.79'3° m. Stone K Stone I Stone G Sron R

