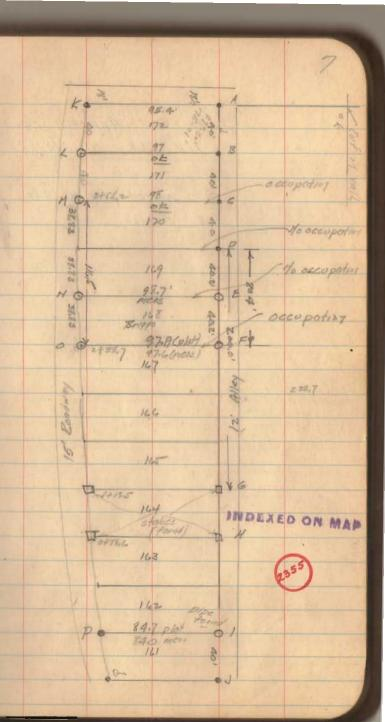
6/9/07 Winnie Tout FL Howell Jurrey of Lot in Russell's Pt Job 110, 137 Measure NW along sidewalk of. 7 JN JIDE JH 168 app 0 +00 bolt in sidewalk - see note of page 155 otco out in 3. side at wolk iron pipe French Wilgos of 5 side wolt (found) 1 137! In tron (2) \$ 01 Rd cot in 5. side work (found) Mark Biller 17 80 cot in 3 side walk (found) JHD Day cot in 3 side work (found) 2 + 40 and at connete walk and force to Soul 3+99 - Noc Ba Find Cao Borr Earling Contract 36' from NE cernel 1022 Marster 185 on tence line to rear at lots an - Le Rey Johnson M stake Be 198 Mipe (found) SW car Krouskop SE 0+00 96 frenetices corner Herts or Both line Condle E E Rotzermeyer pipe (tound) corner to Kolte & Born 3+43 208 (peca) FIRE CON Decds \$011 for 345 bet pipe Minnie Tost 197.2' Short 2.00 218 1200 216 franke Pistopoting at shortage 60.44 Mollie Weerer Wertzh INDEXED ON MAP IP 61.64 (210) Wright) 60 6 4 02. Cx 40.64 99. 42 342.99 John Krouskop (197, 37 might) 143 172-

G.A Makeep 6/10/47 F.L. Howoll Jurvey of 18 X24 Job Ho 136 out at depot lot in quincy ohio for The United Telephone Ca Street A Record. -1 254 1 CCCB. St L.Ry Co to The United Telepilme Vol 187 Pag= 333 11-5-95 QC, Jos W. Blackley to Belletostance & Indano 2R. Doge 110 -24.7 24.75 See County Engineer's Book 492 Pages 58-59 6 Survey by S.A. Bucheney 4-4-1912 155 store (Note SAB) not searched for. A 25 4' Wat XN corner bldg used 15% for & Miami. (SAB's record) 157 store Goord/ accepted for & Miami and & New west. 20.75 24.75 sq nead both (sel) in side work New St MH con to TERPAR Co Lot 3 24 pipe (set) ME cor Telephere Lot P 24' gipe (set) SE cor Telephone Calet 24.75 E 15.5' -Notes of Depot Lat. 39. head bolt (set 1 in sidemalle SW ser TEL Lo Lot. 1192 Page 58-59 X in walk (found) 14 X in walk (found) INDEXED ON MAP

1010

1= 40'


See page 8 6-10-47 toroporoacy tor 18 Street 6-11-47 Survey for shires Briggs Lot 168 Rossells Point Ohro 100 bor (food) A 1007 bar (found) B 1007 bar (tound) 6 ton bar (found) D pipe (set) midney between D and F E old stoke (found) pipe (set) F. 2"x2" stake and tack (found) 6 2"x2 stake with tack (food) H pipe (foond) 1/2" iron bor (foond) 1 iron bor (found) K pipe (tourd) 2 pipe (foord) M pipe (set) N 11 pipe old (found) 0 bar 3/4" (foond) P West along 3 line of Lots iron bar at P. 0+00 0+78.6 2"12" stake lots 163-164 1+18,7 2" × 2' stoke lots 164-165 1+98,5 Iron bor 355,2 2+38.7 pipe at 0 238.7 3 1165 001 101 3+85, Pipe of M

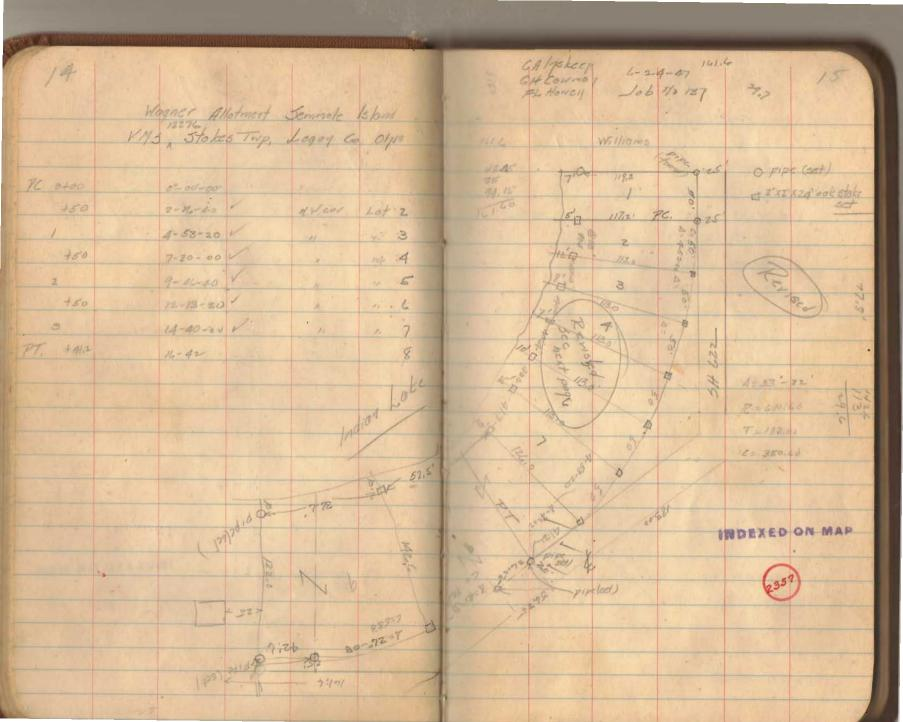


CA. Hokeep 6-12-47 FL. Howen 9 Hub withtade SHD £ 16H 168 50/hc 3HD 252+01.75 Locotion of Approach Section. 1CH 168 at sto 252101.75 . 11 13.05' 7 0+50.13 540 spite 1 Pipe 40' Pipz 40 18 See preceeding page for 15-- to of approch as marked by fot sorry 171' 172 - 1400 SAD SPIKC Gorag 119 10 40' 10 G -9.15 12 - and 777 18' No Cat II-S-D 26H

CAInsteep 4/18/07 F Howen Job Ho. 111 11 10 Additional Notes Mrs obver Briggs Job 111 Ade (foord) pipe (foord) A 141 1/2" bar (found) 1/2" bor (foord) 140 159 1/10 pipe (food) - - - 11/2 pipe (todat) Dayton Porce & Lt Co.

200 110 137 12 Survey of tract Between SHAWNEE 13 BE SEMINOLE 15 INTIAN LAKE Stakes 12274 . \* 1.





233.0 Cais 213 64.5 172.2 . 62.5 172.2 7 2. 4 Restaking Hagner Allotment Job 10 137 Dellection At +0 Dist Middle Lot 3 25 2-05-10 3-9 30" ook 6-15-20 4-5 50 5-6 10-25-50 50 14-36-10 6-7 50 16-36-45 inlot 7 24' on rear at Lots 113 from front 2'-00' 4-7 74' 6-10-20 5-6 336 10-20-40 4-5 33.4 10-31-00 3-5 336

7-7-47 0 Pipe CAMSLEEP. S. Z. 8 GH Commer 172, 2 105:0 FL. Howell (toond) Williams 110 0 RIPE (food) 119.3. 50 Votes . 117.2 dipe 6 (foord) 2 stokes (set ) = 113.0' pipe (set) 0 113.01 2-05-10 2-20 Par 83-18' 4 4-10-20 440.27 14 11 trai 29 30" oak of 雷 Lot corner 20 40 5 43.00. 1= 53-13-30 RT 368173 113.01 7= 110.00 2000 C=210.8 Sel 201 2.78 文 hto" Lot nombers placed on stoke with yollow keel INDEXED ON MAP

7-9-47 18 Job 10 132 G.A. Mekeep Et Corney Surrey along SH SE 273 Metol VM3 15393 Richland Trop Lagan Co. 540 for Contre e Mortes Glegs Folk Inderinity Company of 040 ICHT OF WAY Glege Falls, New York Local office 60 E Brood St. Easter martine Columber 15 Ohio See Book 7 Page 90. 4-26 250' 25.0 ore tres destan 15 d Thi

EAL 20 Job No 132 21 + Hall of she lost of "on the All stumps except the ore noted "broken" are from trees out in the last year or ton fail at sto watering of the plail of the say 115' 10t m.P. Stone -Hall at sta A picel O 1 321 stan of stan Joint ST.44 in 12 m ۲ 0.20 11 151-00 ganickar 10 contra 11 delitore B. Jorn 8410 m .

Job to the opipe AE cor Lat \$20 tours 0- 3- 3-30" Surray for Belktortains Perclopment 60. 1 Lot Nas 369 370, 371, 372 (to) Steer Lake Fiers, Ogia 51.01 Michalson FAIEVIEN APTITION 52.47 T 355 25' 25' 369 "/4" pipe (found) & center st Westline Jouthst A 3/4" pipe (found) SE car lat 377 B 355 370 pipe (found) SN cor lot 277 pipe (tourd) NNews lat 338 (Not shown of 027 3/4" & bor leef 14 100 pipe (ford) of it car alig 358 373 "/4" I iron bor (Tourd) F 3/4" + iron bor (set) 6 359 20,0 313 100 pipe (found) ME cor Lot 354 I " iron pipe (tourd) SE car Lat 360. 224.10 375 ber page 24 INDEXED ON MAP 16 16 0

15/47 FL Havel Ale black billy BH Der Lo. 1/4" of bar (found) 1 50, 0' fordai 376 \$77 NELE - Agy pipe (tound) Legter St.

370 120+00 Job 1/0, 138 0 530 T& R13 ME 5 Concrete May for Libert Trip Logan Co Joe Garber 117+36 401 See Book 10 Page 103 7/18/47 6 055A 8 set Iron Pipe A B 16 5 0.414 2 25 C frog bors 1 17 11 (food) 4 4 0,9191 E F 11 12-26-47 11 3 0.36A' J. H. Inskeep Bob Hughes Pipe (found) 2 OBLA Y W 1 036A 4 3 G 0.554 111 B 0.414 INDEXED ON MAP SH Sta P K 2001 0.55A Concrate. 2 100' 5 line 530 To RB Works B

CAMPSteep 10/2/48 Cloudy GH. Commer 10/2/48 Cool 34 35 Part at rms 1399 Lake Trop, Besterontarie 44 for Holmes Kress "Elnis) to. all and 1/4 "Toet NA 3/4" iron ba 12 - Sandusky Arc 190 Warbar & Linden and Sandusky (found) 6+82 Appres. Line 1990- 4399 INDEXED ON MAP 360 -

the statistics 34-14 25-146 CA.Hakeep 36 GH Conmal 37 2017 11/00.0 Foster Davis Survey for Belletestains \$ 30 1 SH 168 Perclopmet Co Washington Trip Logan Co SITARS Rossells Frint 2 A 370 235+ 80,18 23.19 A,B,C,D,E, F 107 pipe (found) 35 Stakes set at los' intervals 125105 メヤ 07 E and 30' 15 and so' 2 PC to PT 100/1507 75 0 90 PT + 92,17 12-53-20 the states the 574 5+00 90.2 10-53-30 85-47 Each 100' 07 2 D 8-42 4+00 set stoles on & and 30' 8 000 2 + 5+9217 Apr here 3400 6-31-30 INDEXED ON MAP 2 +00 421 1 apple (set 130 P 2361 1400 10 2-10-30 Rutised Road RL A= 25°-47 PG, 0400 00000 280' Lat Rt angles to R = 1320.88 Sta. 235+80,18 0=40-21' T= 302,31 Le: \$92.7

C.A. Miller 11/4/45 38 Survey for BHT Per Co SITTRY Washington Trop near Rossells Point, Ohro See preceding page A iron pipe (found) C in pipe (toond) AB lies 1.06' H. Not iron pipe a stakes set for rough grading (line) of & of street and pre in approximate location of E Compotation Book 12 Page 41

39 and the section state 4+205 - 79,3 -3+705 - E 8.4 m 3+20.5 - 59.7-24 51.5.1 2 +70.5 -2+20.5 0 44.3 5 517 2 Modison St to line" 0+00 400.21 o Iron pipe

40 Revision of work on 11-27-48 210.2 C.A. Inskeep BH Per Co, Noshington Trop Page 36 41 Logan 60 5 51 T7 28 SHO Survey S.H. 168 Russells Point Revised Curre 00 From SHD Sta 235+80,18 161 Rotway Stakes on & and 30' Rond L PT A=25-47 12-53-30 + 59.6 D= 3+59-30± P.C. & too & Proposed street R= 1346.05 4 11-43-30 T= 335,56 1= 659.6 5 9-46-4-4 7-49-00 Pl. Pape 16 3 54.75 5-51-45 3+35,56 P/ Z 3-54-30 36 161 4 it o Page 1-57W P.T. . PC 0200' 51

5-7-49 CAMSLEED. EMMILLER 43 Sec Book 11 Page 86 42 Survey of Lot 594 Dickorelltown Bood and part of 527, TE, R13 As showy DOT plat MRS in West Liberty Ohio 4814 23,8' 7- 70' -Less than 1 Rooa EARL TROYER TRAFER ADD to 545 N 59500 594 A Stake (set) of J. side Rickerell towy Road 48,4' west of B in line Nest Liberty with lot stakes to west (found) - 70' -> B Ha 1007 pipe (found ) NE cor Lot 594 15 Alley 2"X2" stake (set ) in line with 46.18 6 AB 70' west at west line 3 2"x2" stake (set) at intersection of D 591 592 593 546 547 2 AC and El Pipe (tound) SE correr Lot 545 E TROYER ADD -Ho bar - Got on Line GE F Do' west at E (west line liberty) bT Leonard Street G 2"x2' stake (set) . 3E corlot 594 stake (tound) Swear Lot 595 46,18' E of J and of linz in line with lot stakes to with lot stakes to west. 2"x2" stake set 3h eor Lit west K 3/4" iron bar (found) NE cor 594 of line with stakes Lot 592 To west and so' E of J. 2362 iron pipe (found ) SE cur INDEXED ON MAP Lot 547

51,80 2000 stag Job 89 CAINGLEER EM Miller 52,18 75 C.A. Miller 5-14-0 Staking for Belletontaine Der C. 12200 Mostrator Trip Logor Co 51 T7 E8 Block 1 1 A- 75- 47' yers-19 hole 225+9618 2' RotLe 2.35+ Marzo iron bars (sct) 80,18 1001 & Approach 50 25. 150 220 74300 235 42.1 1001 232 0 100 1 251 2 230 +65 160 7182 and the second 1 229. 1320 262,000 -160 18-12-65 " iron bars (sot) 163 901 HAM NO GIXIGM 10 Be

9-24-49 46 150-Belletortoire Development Co CA Inskeep Block Z 115 Washington Trip Logar Co 51, T75, REE JA Alley GA Miller 136 -9,82 45 A=2-26-44 1000257 30 0 900 Lincoly A25-10-40 YA W x 18" iros bars set . 1093 Abiles 1"xz"x (8" with lot mumber of each side set of each iron bor 1092 1091 = 1090 -43 10 89 1088 1087 150 INDEXED ON MAP 93. 20 108L 15-900 115,54

pipe (faund) 1415'(set) Oak Aeres Jame 1= += 15-38 48 10-8-29 subdivision, 4= 15-49 8 6-12.51 M2 6 3 443 55 150.244 H. Hadley Black A= 2-28.00 5=71.98 1= 11-30-10 C = 389.29 154-30 C'ALD! 11-34-11-57)44 (r) 10g A=3-12-18 C=92,05 74.29 A=4-20-10 C= 125:07 4W 12029 P. 200 11.15 24 330 " iroy bare sot! 1099 1114 46,2 132,69 100 O-WIF 2-14 2 1098 3 1113 129,90 4.32 13 507 JU P 1097 \* 1103 1112 125.02 4=1-28 C: 37,91 1096 -1104 20 100 -4311 125 1801 -0-400 45 1118 1095 NAU 12 1105 2 201 50 1109 1094 1106 . I states(sat) The 30 200 100' 125 125 44 ne 430 5 200 × MAN NO GEREGUI NS- B 4-80 4= Man 7