The annexed Clar marked Slatt of Mi Seth's addition to the Foun of Pellefontaine as curveyed by Ho. C. Moore August 8 x 9" of D. 1872, is a representation of One hundred and Eighty one lots, logether with the Streets and alleys therein represented as Surveyed and laid off by said He. C. Aleoore on the Raya 8 x 9 days of August A. D. 1872 for and under the direction of J. M. We Deth of Ollefordaine this; The land occupied by Raid, Sols, Streets + Alleys being the the West Corner of The A. W. quarter of Dection No. thirty four, (34) Soun Cho, four (4) and Range Cho, fourteen (14) and the Ch. E. corner of the M. 6. quarter of Section An four (4) Found for three (3) and Clarge Tho. fourteen (4) E. G. M. R. the entire flat contains Suly Eight + 100 acres, of which 39 3 acres are in said Section to, 34. Situate in Lake Township, and 28 9 geres are in Said Section Obs. 4 Situated in Harrison Joinship all of which is located in the County of Logan, and State of Ohio; All the Streets are Go feet wide, except Spring well. Sheet which is 30 feet winde. All the Streets and Alleys rup parallel with, or at right angles to that part of Columbus Street which is in Lake Township; The west end of Columbus Street deflects with the Section line 18 to the South going weekwardly, causing the front ties of lots, to diminish in Sength to the west from the to. Comes of said Section No. 4: The alleys are all 16/2 feet unde, Except the alley in the block bounded by bolymbus, Deymour, Chillieothe and Oaton Streets which is 16 feet wide The small figuers on the fides and ends of lots indicate the length or width in feel and fractions of a fook, sines not marked are equal in length to those marked in lach side thereof, at the outer sides of blocks, The bearing of lines marked and aid plan are from the fresent magnetic meridian H. C. Moore Surveyor. Thowall men by these fresents, that I. A. M. Beth and Algalinda M. Beth his wife of the Down of Bellefortaine County of Logan, and State of This have authorize athe laying off of the 181 lots described and represented by the annered Plat marked "Plat of Mc Beth's addition to Delle. fontaine ve, in manner and form as therein set forth and as above explained & described by Ho. C. Moore, Surveyor in said County State, and they do herely declare themselves to be the forme and lawful owners of the pennises as laid off and subdivided and they do herely dedicate to the Public all the Streets and alleys go shown and retresented on and by said flat to be used for Public Cychwarp forever according to the meaning and intent of the Statutes of this in such cases mule and frouded. Their hands and reals this tenth day of July in the year of our Lord and thousand light hundred and Leventy four I A. Mo Beth Digned Dealed and acknowl Malinda Mc Beth edged in perence of Jos A. Lgurence Jet Fluhart 3 State of This Logan Camy 85. lefore me Josephole. Saurence a Antary Inblie, in and for Raid Gunty, personally appeared . A. M. Beth and Malinda Me Beth and acknowledged the signing and sealing of the foregoing unting, establishing the foregoing Plat and pleasiftion of the addition to Bellefortaine therein described and referred to as being Their voluntary act and deed, and that they hereby confirm the guying and dedicating to the public all the Streets and alleys therein represented as public highways forever. And the paid Malinda Mo Beth wife of the Raid & M. Me Beth being at the Rame time eigenined by my separate and apark from her eaid spusband, and the nature and intent of said writing being made known and explained to her by me, she then declared that she did voluntarily sign seal, and asknowledge the same as her own fee and poluntary act and deed, and that the is still satisfied thereinth this 10 day of July A. D. 1874 Received for Record July 11" 1874 Joseph A Lawrence Lolary Public in for Logan Grunty This Recorded July 14" 1874 J. O. Sweet Recorder.

I hereby certify that the foreyoing plat is a correct representation of Wm. Ramsey's addition to the Jam of Belle bentre in the bounts of Logan and State of This, and in O. O. M. S. Ch. 9672 and containing 13 acres as Surveyed by me and laid out on the first day of Deptember ADT 474, at the instance of Am. Ramsey, Proprietor: That lots Cho. 2 to 16 inclusive Except lots Oho. 10 4 11. Oho. 10 being 74 feet front 75 ft rear and 15 oft deep and Oh. 11 being 74 ft front, 72/2 feet rear and 130 ft. deep and lots to. 23. to 44, inclusive, eleeft lot Cho. 31 which is 40 feet front 71/4 feet sear and 150 feet deep are each 75 feet front, and 150 feet deep! Sot As. 1 is 96 feet front 119 flet rear and 100 feet deep; Sot Ob. 19 is 135 by 170 feet; Lots Cho. 17, 18 + 20 are each 75 ft. fromb and 170 feet deep, and Lots Cho. 21 and 22 are each 75 ft front and 210 feet deep: That the magnetic bearing of Cail road and Centre Streets from the Conforation line is Ch. 37 E.: The alleys between and running parallel with said Streets same bearing. alfolher streets and alleys from the Rail Road S. 53 E. that said Streets are each 60 feet wide: That the alley which commences between Sots The 40 and 41 is 20 feet wide: The alley running parallel with Rail Road Street & Center Street are also 20 ft wide and the remaining two alleys cropsing Rail = road Street are each 16 feet wide. Lots do. 1 to 10 are 50 feet from the centre of the rail road: Robert Shields gives one foot of the sofoot ally at the B. end and 3 feet at the South Corner of his land, all as shown by the flat. Surveyor Logan bounty O. Know all men by these presents that we Im. Ramsey and wife and Robert Thields & wife of Sogan County This

Proprietors of lots and lands shown and described by the foregoing flat, in consideration of the benefits of forded to the proprietors of additions to towns by the State of this have authorized the laying out and platting thereof and also hereby give and grant to the Public the Streets and alleys, described in said flat to be used as public highways

Witness our hands and reals this 21'day of Deflember A. Disy4 Signed Realed and acknowl edged in fresence of mode. Vorter

William Kamsey Elyabeth M. Kansey Robert Shields

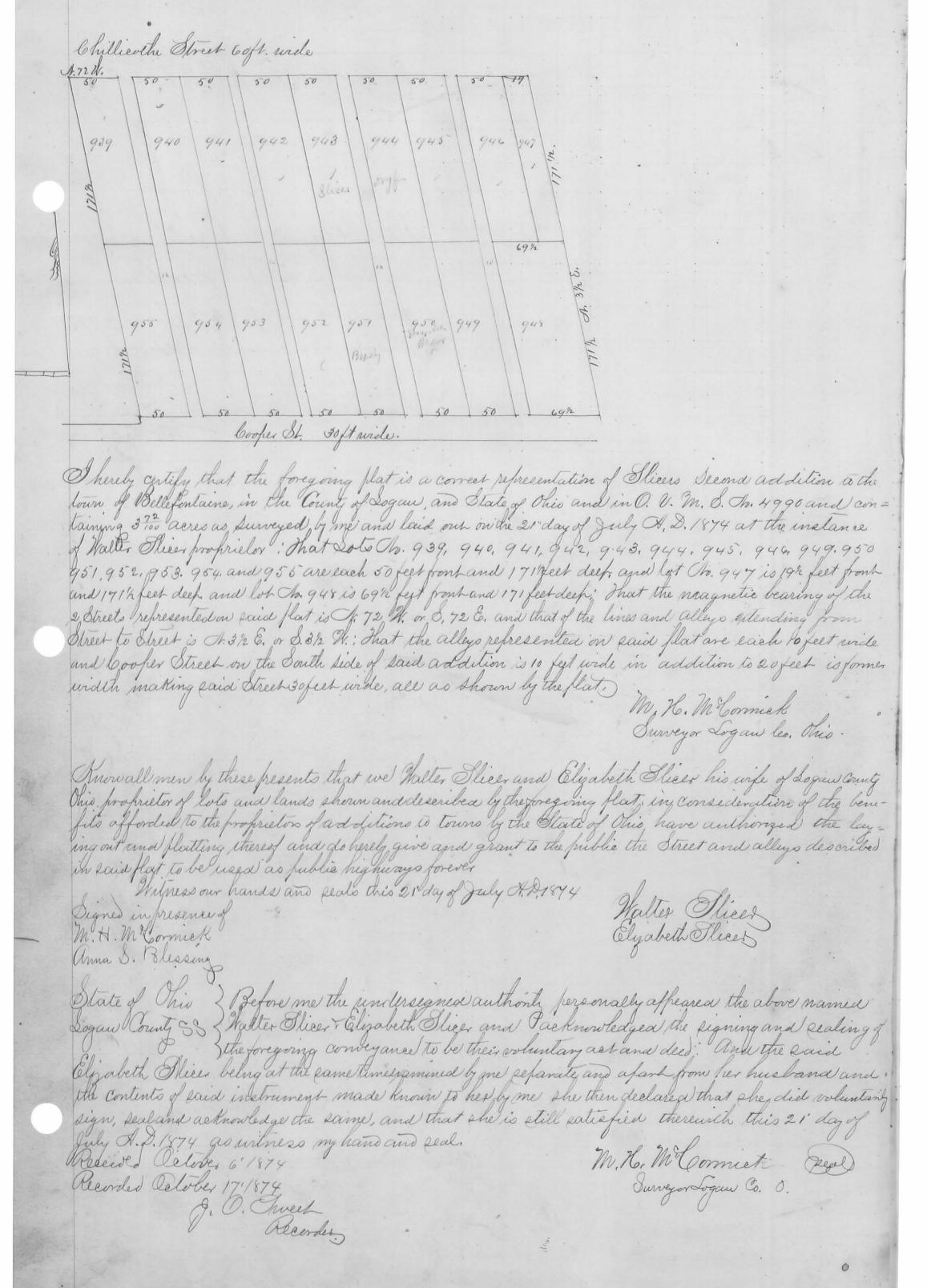
seed Deel

Joseph F. Dennis. 3 The State of Chio Logaw County 55. Before me J. C. Porter a Justice of the Peace in and for said County, personally appeared the above named William Campsey, Robert J. Spields and Elyabeth In Campey Jane Thields, urves of said William Garnsey and Robert. Shields, and acknowledged the Rigning and realing of the foregoing conveyance to be their voluntary act and deed: And the found algabeth M. Ramsey, Jane Thields being at the same time examined by me separate and apart from their said heisbands, and contens of said instrument made know to them by me they then declared that they did voluntarily sign seal and acknowledge to same, and that they are still satisfied therewith, this 21 day of Deptember CAD 1874 as withers my hand and seal of offer Reed. Deflember 23"/874 + Recorded Cel-10"/874

J. S. Tweet Recorder

Justice of the Peace! Geal



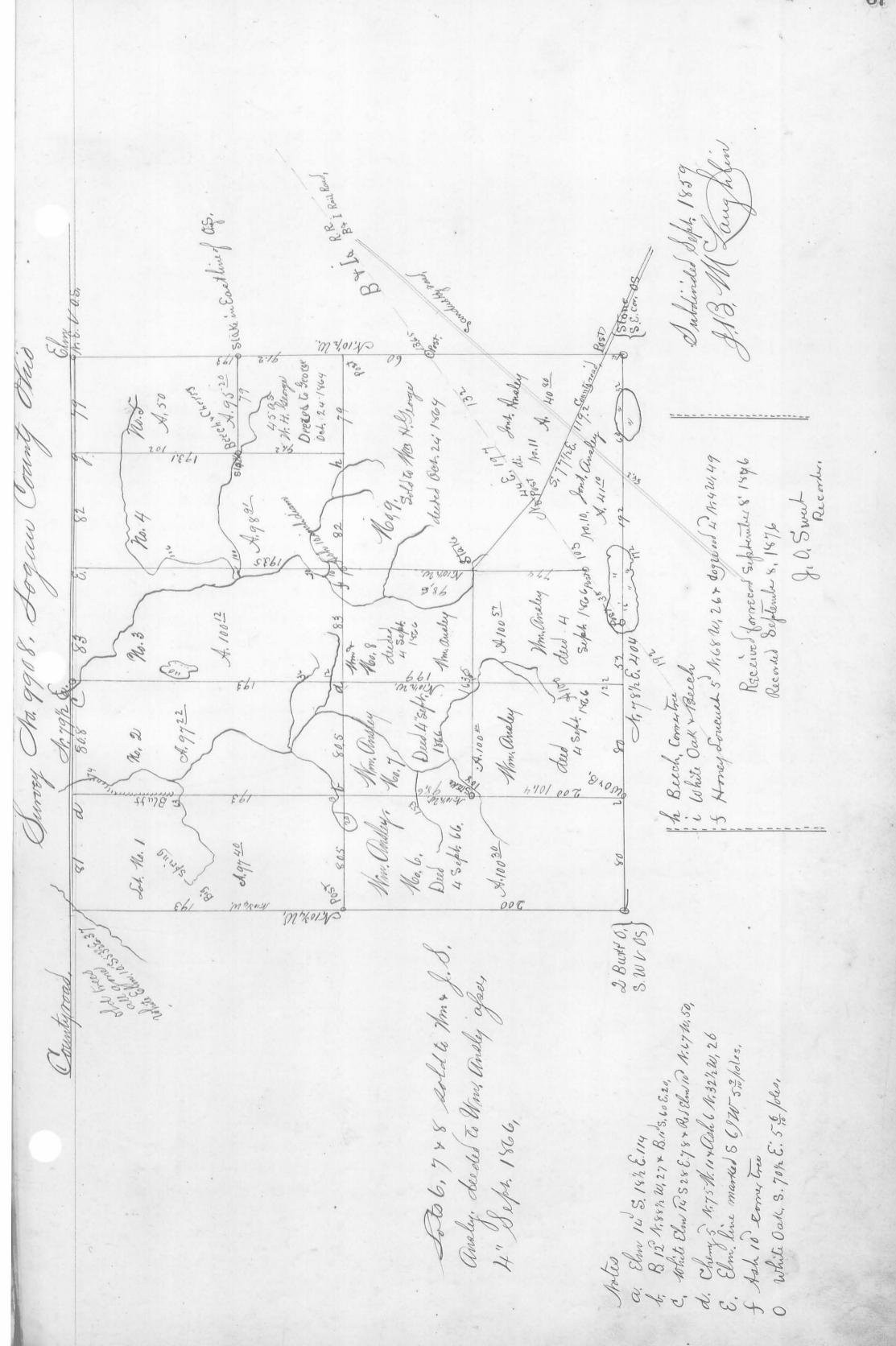


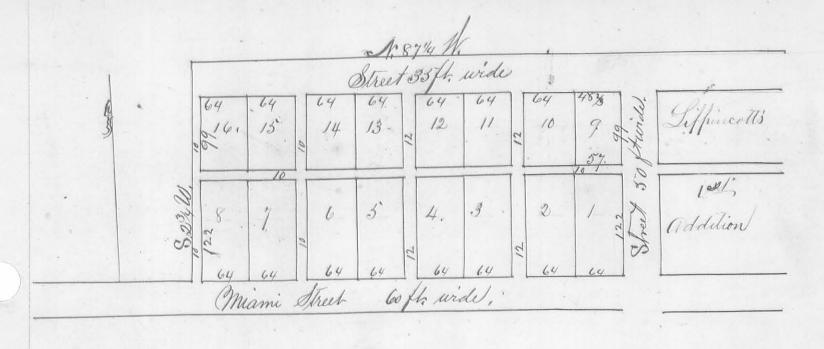
To the Sound of Commissioners of Togaw County Ohio. fundersigned petitioners, and legal voters, living on the territory, in said bounty, described and bounded as follows! (See map of description, accompanying this petition) do ask your honorable body to grant us the printege of incorporating said territory as a village for special purposes in accordance with the Statute lews, of Ohis, found on pages, Laws of O, 1869 Dayes 1304 131, Said uncorporation to be known as Mast Meddleburg; Logan County Ohio; Containing about 220 inhabitance! It. M. Hellings, M.S. Tharp Hearison Hellings, feel Haines, A.S. Humphreys and J. Chesher, are authorized to ach as agents for eais petitioners West Middleburg V. Fept. 4" 1875, Sygnes, H. Hhesher. J. Mintrode J. J. Grubbs. M. Mo. Hellings G. L. Hurford. 6. A. Deason. J. A. Duts Joel Haines Leyis Mocufhy. Stathan G. Oox. g. X. Gool Harrison Hellings Cenry Deaman Mo. R. Williams O. Challon Mm J. Sparke Reuben Hill Q. J. Chesher. L. J. Sallman A. Humphrey M. O. Haines Oliver Marguis L. Anhim Q. Carpenter J. J. Hellings. William Hulching In Seets France Trall, Jr. by bochraw. Thomas Antrin I Williams Jo Inskeep. H. H. Williams 6. 13. Ohesher. J. R. Mare. S. H. Marquis I petition to incorporate certain territory of Logan County as a village for execial purposes "signed by more than thirty voters of this State, residing on such territory; studing or presention to be known as West Middleburg was this day presented to the Commissioners, who were in regular Session in the words following, to with: To the board of Commissioners of Logaw County Ohis. The undersigned pelitioners, and legal voters living on the territory in said bounty described and togunded as follows, (see may of description, accompanying this petition) do ask your honorable body to great us the privilege of incorporating earl territory as a village for special purposes Said incorporation to be known as West Middlebury, Togan County Ohis, Containing about 220 inhabitance! W. M. Hellings. M.J. Tharp., Harrison Hellings, Joel Haines, A.G. Humphreys and Phesher, are authorized to act as agents for each petitioners.

West Middleburg O. Tiph 4" 1875; Joel Haines Lewis Muliphy. 6. A. Olegson J. Sool D. A. Juto Hathan C. Cox. J. He. Pool 36. I Chesher Harrison Hellings Denry Deaman M. R. Williams In Wintrode D. Stratton Mind Sparp, Reuben Hill. O. O. Chesher. B. J. Grubbs. I. J. Sallman A. J. Joumphreys. Oliver Margues L. Antrim 6. Carpenter J. Chesher. William Butchings. J. Wests Isaac Prall fr. Cy Gochran. 6. B. Chesher, S. H. Marghio. Jellings Thomas Antrich Mo. H. Williams In motion, the Commissioners filed December 8" 1873, for the hearing of the above petition, it being not less than sixty days after the filing thereof; Gellefontain O. Dec. 8" 1875. the matter of the incorporation of the village of West, Middleburg Coming this day before the board for hearing and it appearing that the plat of the territory described in the petition for kuch include one tion is not any accurate plat thereof, low motion the Commissioners adjourn the hear ing of said pelilion to Salurday the 18 year, and it is further ordered that the said the learning fairners on or before the day provided for the nest hearing of said petition

| 8.34 E. 274 ples. S. Austin 7 Hores. | |
|--|-------|
| O. Slaughter's Surry State of the State of t | |
| 16. 6. Cochrand. 19 Acres 14 Acres 15 15 15 15 15 15 15 15 15 15 15 15 15 | |
| 10 17 12 20 23 30 4 25 24 | |
| S. Carpent, Service S. March S. Service S. | Myill |
| Los | |

Luditors office Togan County. Delle fontaine This December 180. 1875. The matter of the petition for special furposes of the village of West Middleburg Coming again this day before the Commission ers further hearing, and the said Commissioners finding, that the petition contains all the whatters required, and that its statements are true, that the name proposed for such corporation, is appropriate, that the limits thereof have been accurately described, that the same are not unreasonably large nor small; and the map or plat thereof is accurately made; that the persons whose names are subscribed thereto are legal voters, residing on said territory; and are further satisfied that said notice has been given by the agents, hereloforg named in former proceedings had in this behalf as required by law, and that more than fifty greatified voters reside on said territory, and it further being deemed right and proper, the said Commissioners do now by unanimous Consents order that the said petition begranted, and anyorder be entered upon their Journal to the effect, that the Corporation ad named, and asked for on the petition may be organized; and it is further ordered that a complete gertified transcript of all the proceedings and orders heretofore had herein be made out; which after being signed by this board or a majority of them, shall be delivered together with the petition and the mapaceompanying said petition, and all the other papers on file in the auditors office, to the recorder of the County. that the foregoing is a correct and complete transcript of all the proceedings had before the Commissioners in the matter of the Aneorporation of the village of West Middleburg in said bounty, for special purposes! 21" 1875. fro H. Thewark and blerk of Board of County Commissioners. Jal & Robb Commissioners Lugar Kounty. Filed for record December 24" 1845 Recorded February 25" 1876





The undersigned County Surveyor of Logan County This; herely certifies that the forgoing plat is a correct, representation of Sephineotts Second addition to the Town of Debalf (out side Corporation) Containing 3500 acres as Surveyed by me and laid out on the 5 day of September A. D. 1876 at the inetance of A. J. Sephin costs. Proprieter: Said addition is a spart of fractional Section As. 7. D. 2. R. 14, 16. R. in Pleasant Class and Dounty and State aforesaid; Said addition is immediately that of Sephinicotts 1 addition, and Contains 16 lots with the Streets and alleys shown on plate Tots, 2, 3, 4, 5, 6, 7 and 8 are each 64 by 122 feet. Tot. 10, 11, 12. 13, 14, 15 and 16 are lack 64 by 99 feet. Lot. 1 is 64 th in front 57 th at the alley, and 122 feet deep, Lot. 9 is 48/3 feet on the 35 foot Street, 59 feet on the alley, and 99 feet deep. Street North to 6035 feet winde; The magnetic bearing of the line of the South end of Said lots is A. 87/4 M.: The other boundaries of Said lots are parallel and at right angles; with said course; The alley running Eact and West is 10 feet wide; The 2 alleys toward the west end are lack 10 feet wide and are all Shown by plats)

Know all men by these presents we Andrew & Lippincotts and baroline Lippincotts wife of the Raid Andrew f. Lippincotts of Logaw bounty Chio. Proprietor of Lots, and Lands shown and described by the foregoing plat, in consideration of the benefits afforded to the proprietors of additions to towns by the State of this; have authorized the laying out and platting thereof and do hereby give and grant to the public the Streets and alleys describe in the Raid plat to be used as public highways forever: Said Lots, alleys and Streets to be called Lippincotts Decond addition to the Court of Deconf

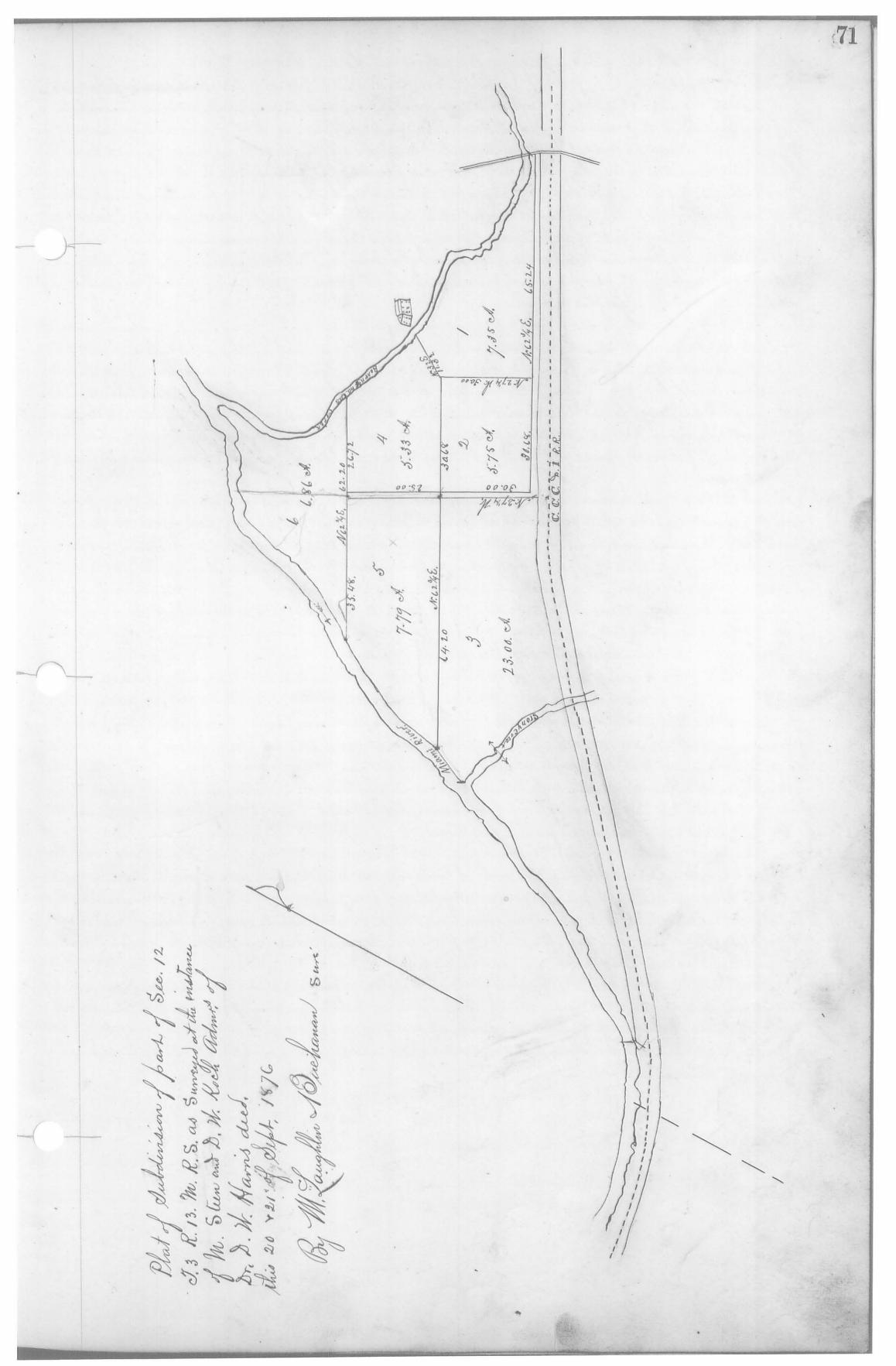
In testimony whereof we have hereunts set our hands and seals this day of Signed and sealed in presence of Samuel Kinsinger State of Ohis Logan bounty SS. Saroline Siphinests. Sealed in State of Ohis Logan bounty SS.

September A. S. 1876, before, me the undersigned, Mayor of the Incorporated Willage of De Inf Ohis the grantors Andrew I diffine its and baroline discipline its who signed and really the within inchange withing acknowledged such signing and realing. On testimony whereof I have hereunts pet any hold and affiled the seal of the Corporation the day and year last above written, I Sanders. Mayor Se forth the source of the Incorporated Village of Delimber, That the proposed second addition of hereby accepted by the purposed donated village, with the donation of the Treets and alleys of paid addition be, and is

Desolved by the Council of the Incorporated Village of Delraft, That the proposed second Addition of hereby recepted by the purposed donates, and paid addition is hereby recorded and made at part of paid incorporated willage, with the donation is hereby recorded and made at part of paid incorporated willage, willage of De Iraff, the proposed Jecond addition to paid incorporated willage by the Lipine of withting thereto and willy of the Rame who accepted, and amend to paid incorporated willage by the Lipine of withting thereto Tiled for Perord Sept. 13" 1876

Recorded November 20' 1876 weeke ander

Ins. M. Richards (blerk),



72 Description of Sands Ourveyed for M. Steen and D. W. Koch, to wit. Situate in Logal bounty this, part of Section No. 12, J. 3. R. 13. M. Rs. to wit . Lob No. 1 of that part of Said section bounded by the b. b. b. A. P.R. the miami River, and Jokengehals, creek as Subdinded by M. Steen and D. H. Roch, admr. of Dr. D. H. Harris decd. and as Shown by Plat of Subdinsion recorded in land records of Rais County; and bounded as follows * Tolginning at a post in the centre paid Rail Road and in the centre of the Wolf mill road from which a Sycamore 20 in di bears N. 46/2 W. 25 htins Thence with paid Cail Road S. 6234 M, 6524 foles to a fost, S. E. Corner to Soh The. 2 of Raid Subdivision; Thence with the Gast line of eais lot Jo. 2 1.27/4 W. 30 /oles to a fost N. E. Comer thereof; Thence It 32 6.11,00 /oles to a post at low water mark in the South side of said creek: Thence up said creek with the meanderings thereof to the centre of Raid Will road; Thence with Raid road to the place of beginning, Containing 7 30 acres Excepting and reserving the right of way along and golf acent to said rail road 65 feet unde 45 feet for said Rail road and 20 feet, for a public highway. Lot No. 2 Same as No. 4 to & Except the No. of lot & Beginning at a post in the Centre of said Rail Road, S. M. Corner to lot No. 1 of Raid Subdivision; Thenewirth Raid Rail Road, S. 6274 W. 3000 foles to a post, S. E. Corner to Loh No. 3. of Raid Subdivision: Thence with the Gast line of said Loty to. 3, and with the centre of an alley 161/2 feet rorde A. 27 14 24, 30/oles to a post, Corner to Lots No. 2. 3. 4 4 5 of Raid Subdivision; Thence with the South line of Raid lot No. 1 A. 6.2% 6.30 to be place of posts of S. C. Corner to Raid Lot No. 4; Thence with the west line of Raid lot No. 1 S. 27% 6.30 ples to the place of beginning Containing 5 3/4 acres; Excepting and receiving the right of way over 65 feet winde along and adjacent to paid rail road 45 feet for it and 20 feet for a public highway, and also the right of way over Rais alley as a Lot. No. 3. Same as No. Pto * Except the name of lot.) Beginning at a post in the centre of said rail road and in the west line of said deetion: Thereed with said line A. 31/2 6. to a post at low water mark in the South Side of Raid river: Thence up the Same with the meandering othereof Cropsing the mouth of Stony creek to a post, S. W. corner to Sot No. 5" Thereo with the South line thereof N. 62/4 E. 64/10 polls to a pook in the centre of an alley 16th feet wide, Corner to Lots, 2. 3. 475. Thence with the west line of said Lot No. 2 and the centre of said alley S. 27/4 E. 30 /oles to a post in the centrest said Rail Road; There with the centre of said Rail Road as it curves to the place of beginning containing 2300 acres. Excepting and reserving the right of way 45 feet wide along and adjacent to Raid rail road. and also the right of way over said alley as a public highway. 4 (Same as Lot No. 1 to *. Except the Ao. of tol) Origining at a fost, Corner to Lots 2. 3. 4 + 5. of Raid Dubdinsion: Thence with the East line of Raid Loh M. 5. and the centre of an alley 16'h feet wide N. 27/4 W. 25 foles to a post in the South line of Sot No. 6. It. E. corner to said lot No. 5; Thereed with the South line of said Tot No. 6 N. 621/4 E. 26/20 foles to a post at low water mark in the west side of said creek, comer to said lot As. 6; Thence up said creek with the meandering other of to a post corner to lot to. I of Raid Dubdivision: Thence with the line there of S. 32 H. 11700 poles to a post A. H. corner to said dot for I and the E corner to said Low A. 2: Thence with the North line of said lot No 2 S. 623/4 24.30 to les to the place of beginning. Containing 533 acres. Excepting and reserving the right of way over said alley as a public highway, of the 5. Same as Lot No. 1 Except the No, of dot.) Beginning at a post; Corner to lots No. 2. 3, 4 + 5. Thence with the North type of paid Lot 16.3 S. 624 W. 64 to les to a post at low water mark in the couth side of Rais over corner to Rais lot the 3: Thence up said River with the meanderings thereof to a post, comes to Lot Ub. 6: Thence with the douth ine thereof 1. 6 2 3/4 6.35 100 /oles to a post come to Lot he. 4: Thence with the west line thereof; and the centre of an alley 16/2 feet wide S. 27/4 E. 25 foles to the place of beginning Containing 7 700 acres Excepting reserving. Lot to. 6. (Same as lot No. 1. Except No. of lot) Beginning at a book at low water mark in the South Ride of Rais piver M. Il. Corner to Sob No. 5° of Rais Subdivision. There up Rais piver with the meandering othereof to a post at low water mark in the west side of the mouth of Rais creek; Thenes up Rais creek; with the meanderings thereof to a post N. E. converte Lot No. 4; Thenes with the North line thereof and the North line of Lot No. 5° S. 62% No les to the place of beginning, Containing 6 100 acres. as per Survey of Sept. 20. 4 21 1876 Rec! HRecorded April 13' 1897 J.O. Sweet Recorder. MLaughlin Buchanaw, Sungos.

| 4 | |
|----------------------|--------------------------------------|
| lonn | |
| S.88 E.19 | 6/2ft 3888 83/1fh 8 |
| \$ 504 no. 982 S.87 | 501 no 13 |
| 3 981 | \$ \$ 10870 gc 5 |
| 980 | 2 969 |
| 979 aug 12 ft; 3. | 8 968 3 10340 ft 3° |
| 978 | 82 |
| 3 976 | 0 0 |
| 9 accy 12/1. | 421/2/4 421/2/4 |
| 974 | 3 |
| 973 | 2000 |
| 972 | 8 4 967 |
| 135/4 | 103/3Hz 5 966 |
| | 36 96 4 See 964 |
| & addition | 3 963 1 2 962 1 2 962 2 961 |
| | Jo & 960 |
| 9 | |
| Sourcesei | 957 956 5 |
| Original Priginal | 7363 |

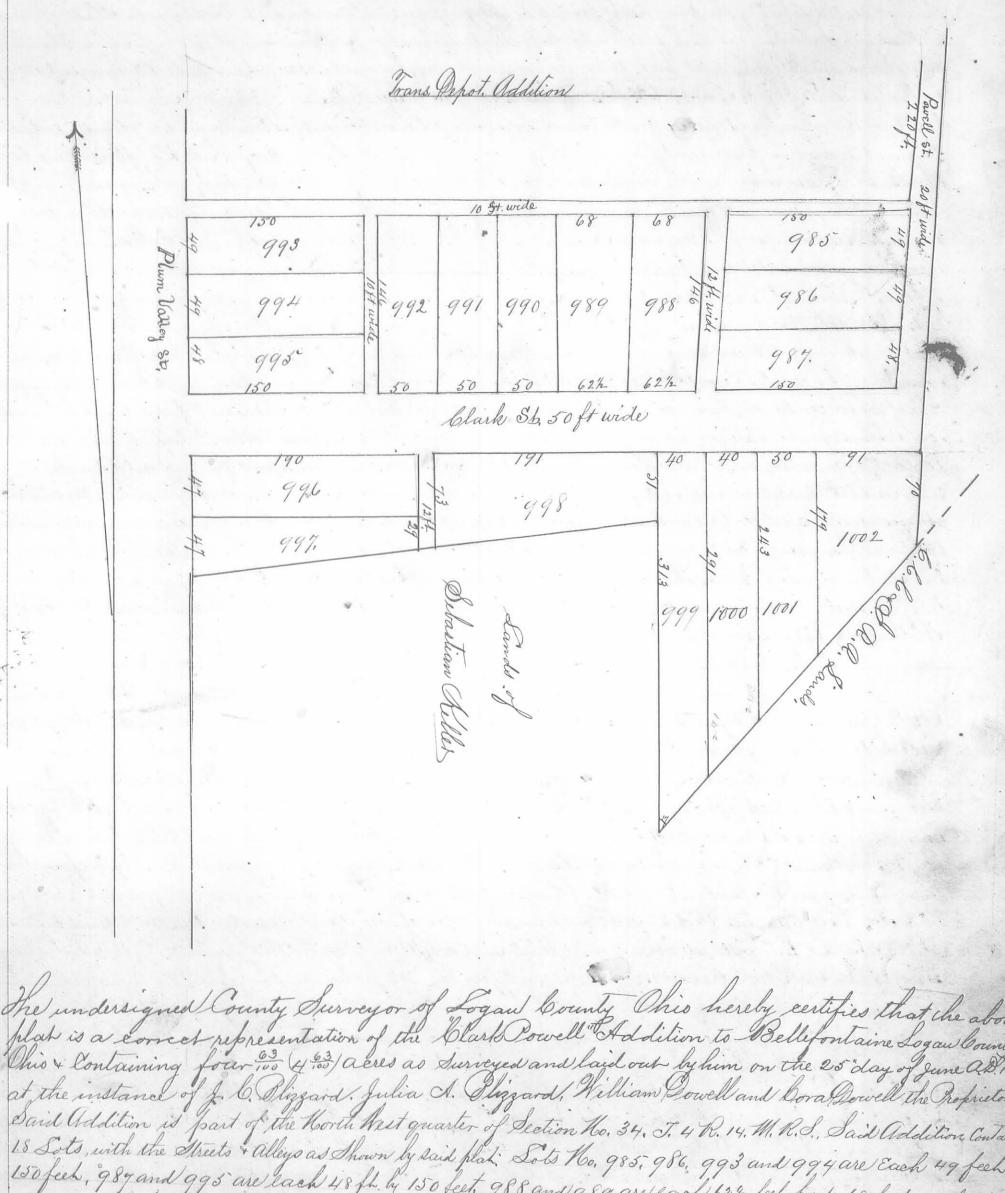
Saurence's 2" Adr to Bellefintaine

Thereby certify that the foregoing plat is a true representation of Sawrences 2 addition to the Jour of Sellefortaine as Surveyed by me on the 2'day of May ad. 1877 at the request of Min Saurence, the proprietor, being a part of the South West gr. of fractional Section to 35, of Town No. 4 and Range Mo. 14, and within the incorprated limits of said lown of Bellefortaine in Lake Township of Loyau County and thate of this, consisting of 27 lots, and with the streets and alleys included contains 6 700 acres of land, The present bearing of lines by the May, Mois, is A. 3 6. and S. 87 6 except to. Mest which is D. by 6, and the Shorth line of the flat which is D, 88 6, all of which together with the length and width of each lot and the width of the Street and each ally an indicated in Jegures Therewo, There is a steno planted at each corner indicated in the plat by the letter & and at each of the other corners a Sugar State was drive at the time of Survey, May 9th 1897, William Lowerence and Caroline Me Vaconne his curfe of Wellefinlaine Logan County Ohis, hereby lay of Laws reneds Second addition to The Incorporated vellage of Wellefinlain in vaid belinty, Said addition Consists of twenty nine lots as discribed on annefed plat with Streets and alleys as therew inclicated and disonbed, Sald lots are numbered from 956 to 984 both numbers inclusive the foregoing elescription survey and Tot made by to a Moon surveyer in Lugaw County Chie May 9 1877, describe a died Streets alleys lots and addition The lots 956 and 958 to 976 all inclusive extend Casto land of Charles & Overtt the adjoining owner, whatever the distance be whether more or less than indicated in plat and the lots 974 to 982 all inche-Sive extend in Same way to adjoining land owners land or alley as in dicated, the South weat corner of Lot Av 967 is at the North Cast Corner of what evas Rauma Street in Vauvence's first addition to Belly intains all Said lots are 50 feet wide except lot 963, which is 60 feet wide, and No 981 is 47/2 feet wide and lot 957 is 51% feet wide, and lot 956 extends to Everetts line, lot 982 extends west to adjoining owner and is 184 feet evide east and evest and 158 feet North and South, but extends North only to land of Many Hallaw whatever The distance to Let 983 is 138/ feet wide band and west between Let No 983 and 983 is a lot numbered 984 les feet wide Cast and wat and running North and South the entire length of Said lots 982 and 983 w distance of 188 feet or more Miliam Vaunine Caroline Mo Vacurenco 3 Defer me The Subscriber at Arlany Sublic in and for Said County this day personally Stale of Ohio, Camo the above named Milliam Vacorence & Caroline Me Vacorence his worfe and actinows Lugan County, S. Second addition to the Incerporated Villago of Bellefortains in Vaid County, with the Streets, alleys lots as numbered and described, and the felat afores and, as their ails and cleed, and addition to said willago, and Said Carolino Me Lawrence being at the same time examined by me deparate and apart from her Said husband and the centents of said instrument addition of made Known and explained to her by me sho then declared that She did voluntarily sign seal execute and admoustedge the same and that she is Still Satisfied therewith as her act and cleed and addition to Said vellago, May 9 1877, Witness ony hand and Antanal Seal, of Scied County at my office in Bellefinlaine May 9"18/8. thotaries Joseph Ho Laurence Et is hereby certified that on this 16 day of May 1877, The Council of the Incorpo-State of Ohio, rated Villago of Bellefontaine in Said County did revolve that the felat and addition Lugan County, to The Inderperated village of Belly infaire is approved as laid out and actinoutedged by plat dated and acknowledged by Thilliam Querne and Caroline Ma Raurauce his wife hereto Set-their hands and the Seal of Said Village this to day of May 1877.

J. M. Ginnis Class

Oless

Mayor of Bellefentaire In Introf Whong the Mayer and blerk of The Incerporated Village of Bellefontaine Regard Jino 30 Hecorded grely 34 . J. O Dever Olecarolar



other undersequed County Surveyor of Logard Dormly Whis hereby certifies that the above plant is a Cornect physesentation of the Clark Dowell Addition to Bellsontaine Logards with Chio & Containing four via (4) are as Surveyed and Laid out by him on the 25 day of sean CB 1877 at the instance of I & Degard. Julia A. Shigard, Pilliam Powell and Bora Dowell the Propietors, Daid Wideliam is Joan of the North Med guarter of Section Ho. 34, 5, 4 h. 14. M. M. S. Said Addition Entwise is Sols with the Strets and layer Shown by said plat. Sols the 985, 986, 993 and 994 are Each up feel of the pet of the sols with the strets and 186 feet, 988 and 989 avelach 187 feet from 18 feet nearly, inches least of the survey, deep, the 996, get and 992 are leach 50 feet by 146 nearly, the 996 is 47 by 1996 feet on Layer from 1996 feet may and 1906 feet on Blask Street the get from 313 feet on Meet side and 291 feet with Daart Side and 1906 feet from 1906 feet from 1906 feet with Daart Side and 1906 feet from 1906 feet with Commission on the side and 291 feet with Daart Side and 1906 feet from 1906 feet from 1906 feet with Street with Street beauth of 1906 in 1906 feet with the Street street of Street in Court Street. The Calley Street is the Street of Locard Street. The Calley Street is the Court of Street in Street wide; purming from Stein Street is Court Street. The Calley Street is the Court of Street of Street in Street wide; purming from Stein Street is the Court of Street. The Calley Street is the Court of Street of Street Street wide; purming from Stein Street of Color of Street Street wide; purming from Stein Street of Color of Street. The Calley Street is the Color of Street Street wide; purming from Stein Street of Color of Street. The Calley Street of Color of Street wide; purming from Stein Street of Color of Street wide. The Calley Street of Color of Street wide.