#### DESCRIPTION OF 3.88 ACRE TRACT:

BEING A PART OF VIRGINIA MILITARY SURVEY #5091, PERRY TOWNSHIP, LOGAN COUNTY, STATE OF OHIO; AND MORE PARTICULARLY DESCRIBED AS FOLLOWS:

COMMENCING AT A RAILROAD SPIKE FOUND AT THE INTERSECTION OF COUNTY ROAD #2 AND STATE ROUTE #292;

THENCE NORTH 81 DEGREES, 23 MINUTES, ØØ SECONDS WEST; WITH THE CENTER LINE OF COUNTY ROAD #2, A DISTANCE OF 1675.70 FEET TO A P/K NAIL FOUND;

THENCE SOUTH Ø8 DEGREES, 34 MINUTES, ØØ SECONDS WEST; WITH A DIVISION LINE, A DISTANCE OF 1774.54 FEET TO A STEEL FENCE POST FOUND;

THENCE SOUTH 10 DEGREES, 00 MINUTES, 37 SECONDS WEST; WITH A DIVISION LINE, A DISTANCE OF 473.42 FEET TO A STEEL FENCE POST FOUND;

THENCE NORTH 85 DEGREES, 27 MINUTES, 00 SECONDS WEST; WITH A DIVISION LINE, A DISTANCE OF 1772.97 FEET TO A P/K NAIL FOUND IN THE CENTERLINE OF TOWNSHIP ROAD #129;

THENCE SOUTH 07 DEGREES, 11 MINUTES, 00 SECONDS WEST; WITH SAID CENTER LINE, A DISTANCE OF 230.04 FEET TO A P/K NAIL SET AND THE TRUE PLACE OF BEGINNING;

THENCE NORTH 80 DEGREES, 08 MINUTES, 00 SECONDS EAST; CROSSING AN IRON PIN SET AT 26.12 FEET, A TOTAL DISTANCE OF 618.56 FEET TO AN IRON PIN

THENCE SOUTH 07 DEGREES, 11 MINUTES, 00 SECONDS WEST; A DISTANCE OF 362.66 FEET TO AN IRON PIN SET;

THENCE NORTH 85 DEGREES, 27 MINUTES, 00 SECONDS WEST; CROSSING AN IRON PIN SET AT 567.00 FEET, A TOTAL DISTANCE OF 592.00 FEET TO A P/K NAIL SET IN THE CENTERLINE OF TOWNSHIP ROAD #129;

THENCE NORTH 07 DEGREES, 11 MINUTES, 00 SECONDS EAST; WITH SAID CENTER LINE, A DISTANCE OF 208,49 FEET TO THE PLACE OF BEGINNING.

CONTAINING 3.88 ACRES OF LAND, MORE OR LESS, AND SUBJECT TO ALL LEGAL HIGHWAYS, EASEMENTS, RESTRICTIONS, AND AGREEMENTS OF RECORD.

ALL SET IRON PINS ARE SOLID, 5/8 INCH, AND BEAR A PLASTIC CAP STAMPED "GARVERICK L.S. 6816".

PRIOR DEED: VOLUME 046, PAGE 410. (OFFICIAL RECORDS)

Jarvery to

K. GARVERICK

THE ABOVE DESCRIPTION IS BASED UPON A SURVEY BY JAN K. GARVERICK GARVERICK 6816, DATED JUNE 1988; BEARINGS ARE BASED UPON THE CENTERLINE OF 6816 TOWNSHIP ROAD #129 BEING NORTH Ø7 DEGREES, 11 MINUTES, ØØ SEÖDNE EAST; ALL OTHER BEARINGS ARE FROM ANGLES TURNED IN THE FIELD.

INDEXED ON MAP

69

CRVEYO TO VEY CONTRACTOR

RECEIVED FDR: A.£ S. MORTIMORE PLAT OF SURVE 1988 JUL5 PART OF SURVEY Nº5091 V.M.L. LSECTION TOWNSHIP \_\_ ~ PERRY LOT\_ RANGE QUARTER COUNTY LOGAN :STATE OF OHIO € CO. RD. 2 N. 81º 23' W. 1675.70 N. 85°27' W. 1772.97' N. B D. D8' E 61B.56 26.12' Z FARMS PC. 410 9 3.88 ACRES 362. LAKEWOOD O.R. 46 592.00' 25 N. 85° 27'W. LEGEND REFERENCE MATERIALS SCALE: 1" = 100 1 SURVEY OF 24.77 AC. D.R. 46 PG. 410 IOD traces ☐ P/K NAIL FOUND 2 P/K NAIL SET 3 INDEXED ON MAP 5159 42P △ RAILROAD SPIKE FOUND 4 JAN K. A RAILROAD SPIKE SET 5 GARVERICK STONE FOUND 6816 PRIOR DEED VOLUME 0.R.46 PAGE 410 O IRON PIN/PIPE FOUND • 5/8" IRON PIN WITH A PLASTIC CAPS TO REF. Nº 1 - & TWP. RD. 129 BASIS OF BEARINGS STAMPED GARVERICK L.S. 6816 V % AS N. 070-11'E **GARVERICK SURVEYING** 915 Toulon Ave. I HEREBY CERTIFY THE ABOVE PLAT AND THE ACTUAL FIELD SURVEY Marion, Ohio 43302 614-389-3139 IT REPRESENTS AS BEING TRUE TO THE BEST OF MY KNOWLEDGE. JUNE 22,1988 4380 U.S. 42 Cardington, Ohio 43315 419-864-8820 L.S. 6816 DATE OF SURVEY JAIN K. GARVERICK

# Lee Surveying and Mapping Co.



Farm Surveys . Lot Surveys . Topography . Subdivisions . Construction Layout

855 EAST SANDUSKY AVENUE BELLEFONTAINE, OHIO 43311

(513) 593-5780

CLAYTON M. LEE, P.S. JEFFREY I. LEE, P.S.

#### KURT LAUSEKER 5.011 ACRES

Lying in V.M.S. 5091, Perry Township, Logan County, Ohio.

Being the major part of that 5.28 acre tract as deeded and described in Volume 404, Page 263, Tract IV, of the Logan County Records of Deeds and being more particularly described as follows:

Beginning at a railroad spike found on the center-line of State Route 292, marking the northwest corner of the said 5.28 acre tract and being a distance of 2699.55 feet southerly, along said center-line, from the center-line of County Road 2 and also being a corner of grantor's 23.94 acres (Tract III).

THENCE, with the boundary between said Tract III and Tract IV, the following 2 bearings and distances:

S  $83^{\circ}$ -54' E, 550.00 feet to a 5/8" iron rod (Set). S  $6^{\circ}$ -14' E, 405.53 feet to a 5/8" iron rod (Set).

THENCE, along the north line of a grain silo area, N  $85^{\circ}-31^{\circ}$  W, a distance of 191.00 feet to a 5/8" iron rod.

THENCE, with the west line of said silo area, S  $4^{\circ}-29^{\circ}$  W, a distance of 60.00 feet to a 5/8" iron rod set on the south line of said 5.28 acres.

THENCE, with said south line of the 5.28 acres, N 85°-31' W, a distance of 239.64 feet to a railroad spike set on the center-line of State Route 292. (Southwest corner of the 5.28 acres).

THENCE, with said center-line, N  $17^{\circ}$  50' W, a distance of 512.35 feet to the point of beginning.

Containing 5.011 acres.

Prepared by:

Clayton M. Lee

Registered Professional Surveyor No.

September 29, 1986

This description prepared from an actual field survey.

ORIGINAL STAMP IN GREEN

INDEXED ON MAP 5/59 43D

& Co. Hwy. KURT LAUSENER, 23.94AC. VOL, 404, PG. 263, TRACTIL 32.58 5 83°-54'E BEGINNING POINT 550,00 W 5.011 ACRES D v, MAJOR PART OF 5.28 AC. TRACT KURT LAUSEKER (VOL. 404, PG. 263, TRACT II) N 85°-31'W SILO AREA I 239.64 SCALE ~ 1"=100" X= RR SPIKE FOUND DET " SET SET SURVEY OF 5.011 ACRES THE 5.28 ACRE TRACT (VOL. 404, PG. 263, TRACT II) V.M.S. 5091, PERRY TWP. LOGAR COUNTY, OHIO DETTREY V. LEE REG. SURVEYOR 6359 SEPT. 23,1986 INDEXED ON MAP 5159 431 **DRIGHNAL** STAMP IN GREEN

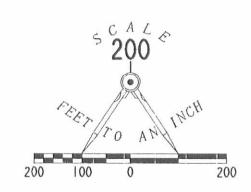
L-1475-4



COUNTY HIGHWAY 2

CHARLES W. BROWN

6.130 ACRES O.R. 400, PG. 855



LEGEND

- 5\8" IRON ROD SET
- 5\8" IRON ROD FOUND
- RAILROAD SPIKE SET
- I" IRON ROD FOUND
- SMALL FENCEPOST FOUND

REFERENCES: LGOAN COUNTY ENGINEER'S FIELD BOOK 579, PG. 61-62 SANDY ROSEBROOK O.R. 308. PG. 136

O.R. 308, PG. 136

SANDY ROSEBROOK 6.39 ACRES

5.21 ACRES

FRANK E. WOLFE 6.99 ACRES O.R. 202. PG. 828

TE OF

LEE

AL STAMP

RETRACEMENT SURVEY OF THE ANDREW R. WHITFORD AND MICHELLE D. WHITFORD ORIGINAL 5.29 ACRE TRACT (5.286 ACRES BY THIS SURVEY) OFFICIAL RECORD 265. PAGE 777 VIRGINIA MILITARY SURVEY 5089 PERRY TOWNSHIP LOGAN COUNTY. OHIO WINDE OF COM

SURVEYED BY:

JEFFREY 1. LEE PROFESSIONAL SURVEYOR 6359 AUGUST 18. 1998

COPYRIGHT 1998 BY:

ORIGINAL STAMP IN GREEN LEE SURVEYING & MAPPING CO. . INC. 117 North Madriver Street BELLEFONTAINE, OHIO 43311

(937) 593-7335

D-331 MICHWHIT L-1982-3

2 WORKING DAYS BEFORE YOU DIG ALL TOLL FREE 800-362-2764 OHIO UTILITIES PROTECTION SERVICE.



PECID 3-24-98 SMM ON

### LESLIE H. GEESLIN

REGISTERED SURVEYOR 5248 P. O. BOX 274 RUSHSYLVANIA, OHIO 43347 TELEPHONE: (937) 468-2793

#### **CUTCHER SURVEY**

February 27, 1998 -

The following described real estate situated in the State of Ohio, County of Logan, Township of Perry, being part of Virginia Military Surveys 5089 and 5091 and more particularly described as follows:

Beginning at a P, K. nail found in the centerline of Township Road 129 at the southwest corner of John P. Metzler, etal's 8.76 acre tract as described in D. B. Vol. 351 Page 211.

Thence with said Metzler's south line S. 84° 40' 04" E. 1802.07 feet to a 5/8 inch iron bar set in the west line of Rex S. Miller etux's 22.99 acre tract as described in D. B. Vol. 356 Page 412, passing a 5/8 inch iron bar set at 25.23 feet.

Thence with said Miller's west line and the west line of Mitchell Garrison etux's 11.42 acre tract as described in O. R. Vol. 342 Page 402 S. 10° 31' 17" W. 398.67 feet to a 5/8 inch iron bar set at the northeast corner of Daniel T. Davie's 12.159 acre tract as described in O. R. Vol. 160 Page 166.

Thence with said Davie's north line N. 84° 40' 04" W. 1770.34 feet to a P. K. nail found in the centerline of said T. R. 129, passing a 5/8 inch iron bar set at 1745.32 feet.

Thence with said centerline N. 7° 20′ 19" E. 342.65 feet to a railroad spike found at an angle in said centerline .

Thence with said centerline N. 2° 19' 57" W. 57.47 feet to the place of beginning.

Containing 16.291 acres more or less of which 0.115 acre is in the right of way of T. R. 129, 2.520 acres are in V. M. S. 5089 and 13.771 acres are in V. M. S. 5091.

The above described 16.291 acre tract being all (8.200 ac.) of Richard D. Cutcher's 8.20 acre tract (Parcel 1) and all (8.091 ac.) of his 8.16 acre tract (Parcel 2) as both are described in O. R. Vol. 286 Page 111.

Bearings are based on an assumed bearing (N. 7° 20' 19" E.) for the centerline of T. R. 129 in this field survey by Leslie H. Geeslin, Reg. Surveyor 5248, on February 27, 1998.

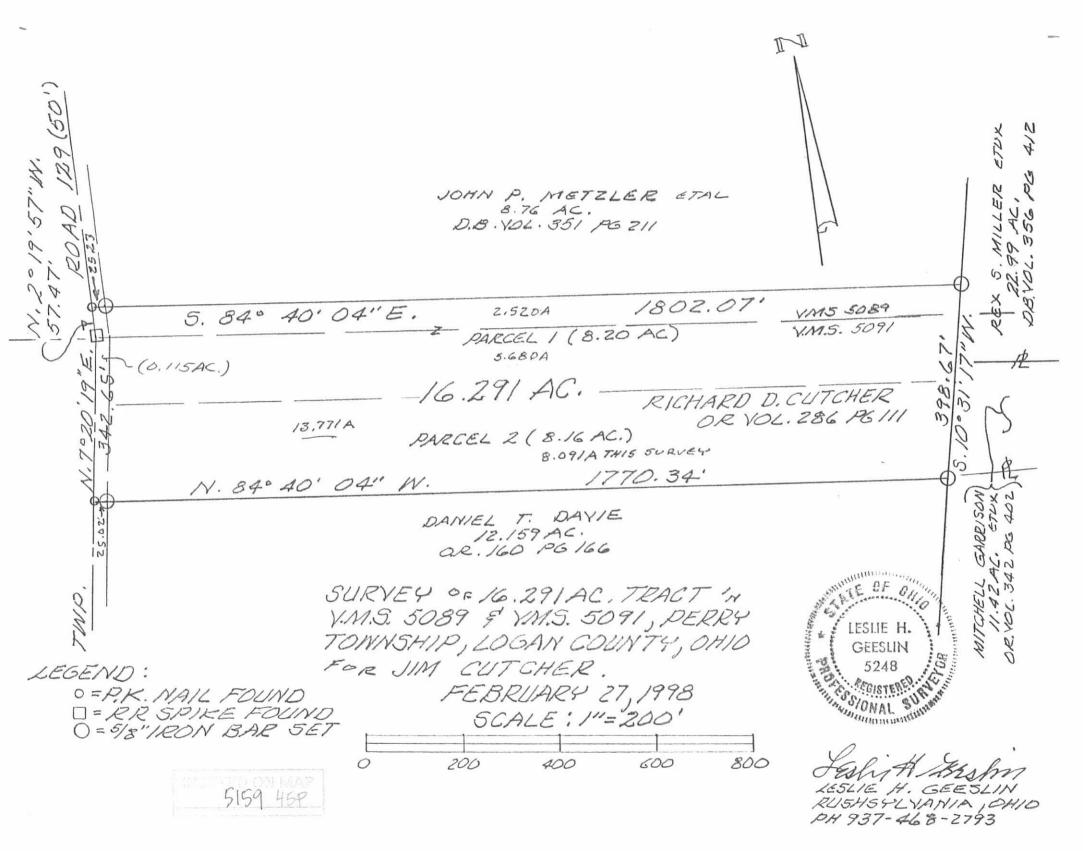
45D

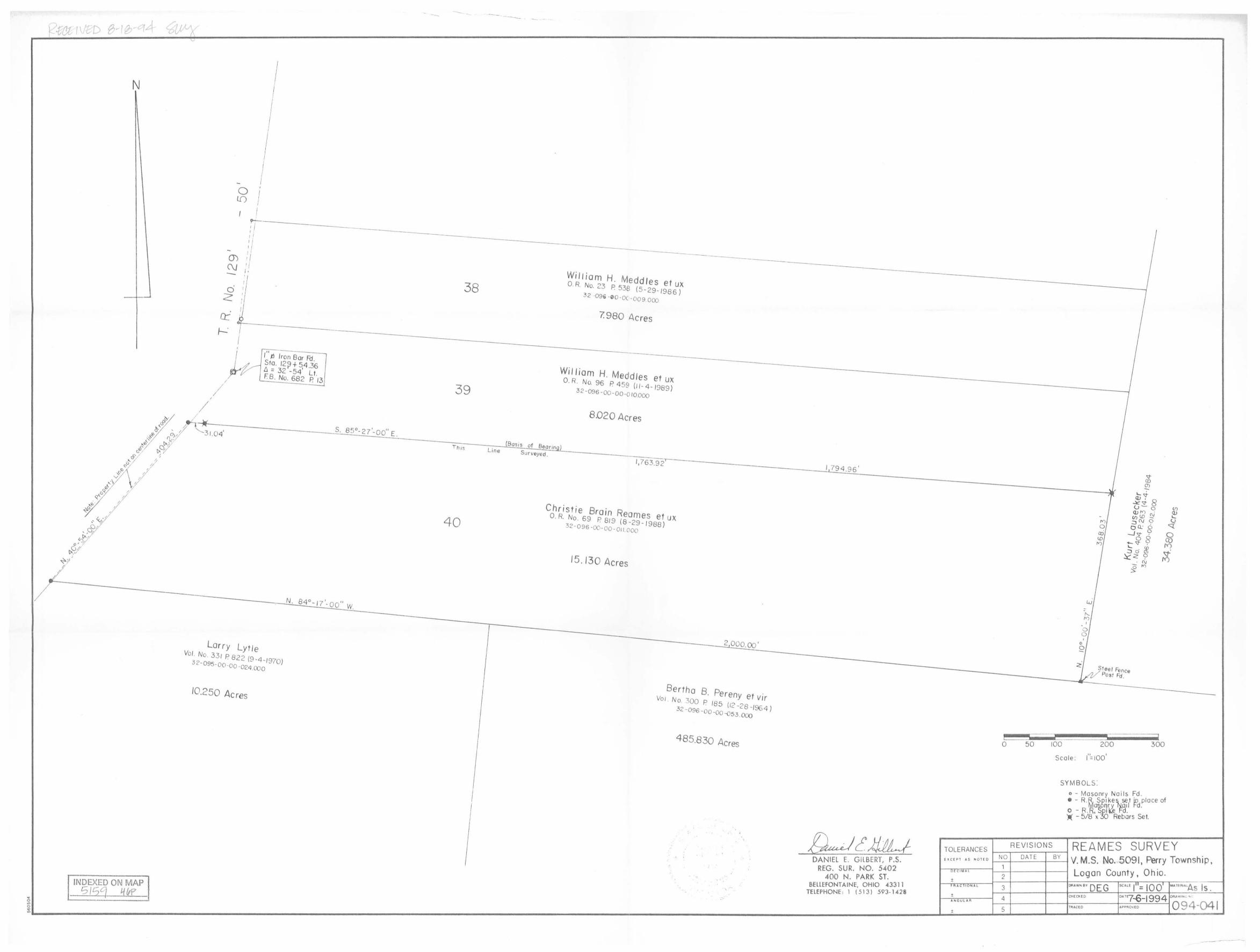
LESLIE H.
GEESLIN
5248
ENGISTERED

SONAL SUMMERICAN

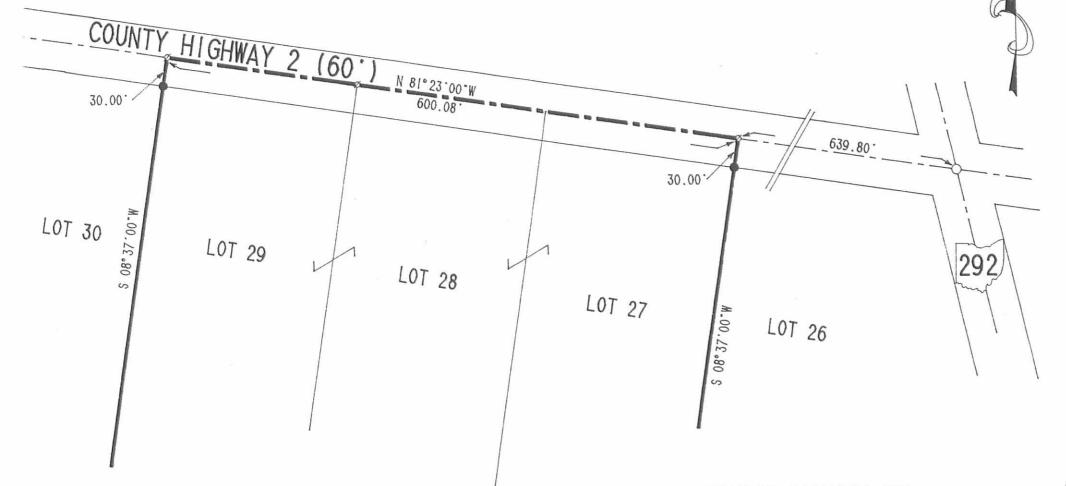
S

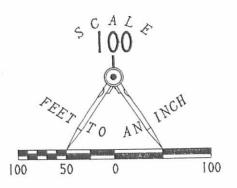
PERRY\33\CUTCHER.SAM





NOTE: THIS IS ONLY A PARTIAL BOUNDARY SURVEY AS DEFINED IN CHAPTER 4733-37 OF THE OHIO ADMINISTRATIVE CODE.





#### LEGEND:

- 5/8" IRON ROD SET
- O 5/8° IRON ROD FOUND
- Ø NAIL FOUND

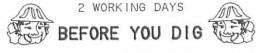
PARTIAL RETRACEMENT SURVEY OF BABY FARMS LOTS 27. 28 & 29 VIRGINIA MILITARY SURVEY 5089 PERRY TOWNSHIP LOGAN COUNTY. 0HIO SURVEYED BY:

JEFFREY 1. LEE PROFESSIONAL SURVEYOR 6359 JANUARY 11. 1994

LEE SURVEYING & MAPPING CO. !43 East Columbus Avenue BELLEFONTAINE, OHIO 43311 (513) 593-7335

D 229 CBROWN

L-2155-4



CALL TOLL FREE 800-362-2764



## Lee Surveying and Mapping Co.



Farm Surveys . Lot Surveys . Topography . Subdivisions . Construction Layout

855 EAST SANDUSKY AVENUE BELLEFONTAINE, OHIO 43311

(513) 593-5780

CLAYTON M. LEE, P.S. JEFFREY I. LEE, P.S.

#### FRED STIRES SURVEY

Lying in V.M.S. 5091, Perry Township, Logan County, Ohio and being out of that 92.54 acre tract deeded and dsecribed in Volume 360, Page 199 of the Logan County Records of Deeds and more particularly described as follows:

Beginning in the south line of said 92.54 acres, being the most southerly point of said tract at an iron post marking the northeast corner of the Bertha B. Pereny 435.83 acre tract (Volume 30, Page 185) and the northwest corner of the A.R. Gussler 98.96 acres (Volume 356, Page 185).

THENCE, with the south line of said 92.54 acres, the same being the north line of said 435.83 acres, N 84°-17' W, a distance of 56.14 feet to an iron rod set at the northeast side of a large wood post.

THENCE, N 3°-48'-30" E, a distance of 516.86 feet to an iron rod.

THENCE, S 88°-25'-10" E, a distance of 332.05 feet to an iron rod.

THENCE, S 22°-09'-10" E, a distance of 515.35 feet to an iron pipe set in the north line of said 98.96 acre tract. This point lying S 86°-02'-38" W from the southwest corner of Farm No. 13 as shown in Perry Township Plat Book page 33, a distance of 404.45 feet.

THENCE, with said north line of the 98.96 acre tract, S86°-02'-38" W, a distance of 505.91 feet to the point of beginning. Containing 5.160 acres.

Last preceding deed reference: Volume 360, Page 199.

Surveyed by:

Clayton M. Lee

Reg. Surveyor No. 6181

9-30-77



5159 48D-1

### Lee Surveying and Mapping Co.



Farm Surveys . Lot Surveys . Topography . Subdivisions . Construction Layout

**855 EAST SANDUSKY AVENUE** BELLEFONTAINE, OHIO 43311

(513) 593-5780

CLAYTON M. LEE, P.S. JEFFREY I. LEE, P.S.

#### STIRES

#### ACCESS EASEMENT TO 5.160 ACRES

Lying in V.M.S. 5091, Perry Township, Logan County, Ohio and being a twelve foot (12 foot) wide easement to that 5.160 acres and being along the south line of that 92.54 acres lying in the name of Dana R. Shirk etux as deeded and described in Volume 360, Page 199 of the Logan County Records of Deeds.

The center-line of said easement being as follows:

Beginning at a point in the center-line of State Highway No. 292. Said point lying northerly from a southeast corner of said 92.54 acres and also being the northeast corner of that 98.96 acre tract. (Volume 356, Page 185).

THENCE, S 72°-10' W, parallel to and 6 feet northerly from the south line of said 92.54 acres, a distance of 1650 feet to a point 6 feet northerly from an angle in said south line.

THENCE, continuing 6 feet northerly from said south line, S 86°-02'-38" W, a distance of 404.45 feet to the east line of the 5.160 acre tract.

Prepared by:

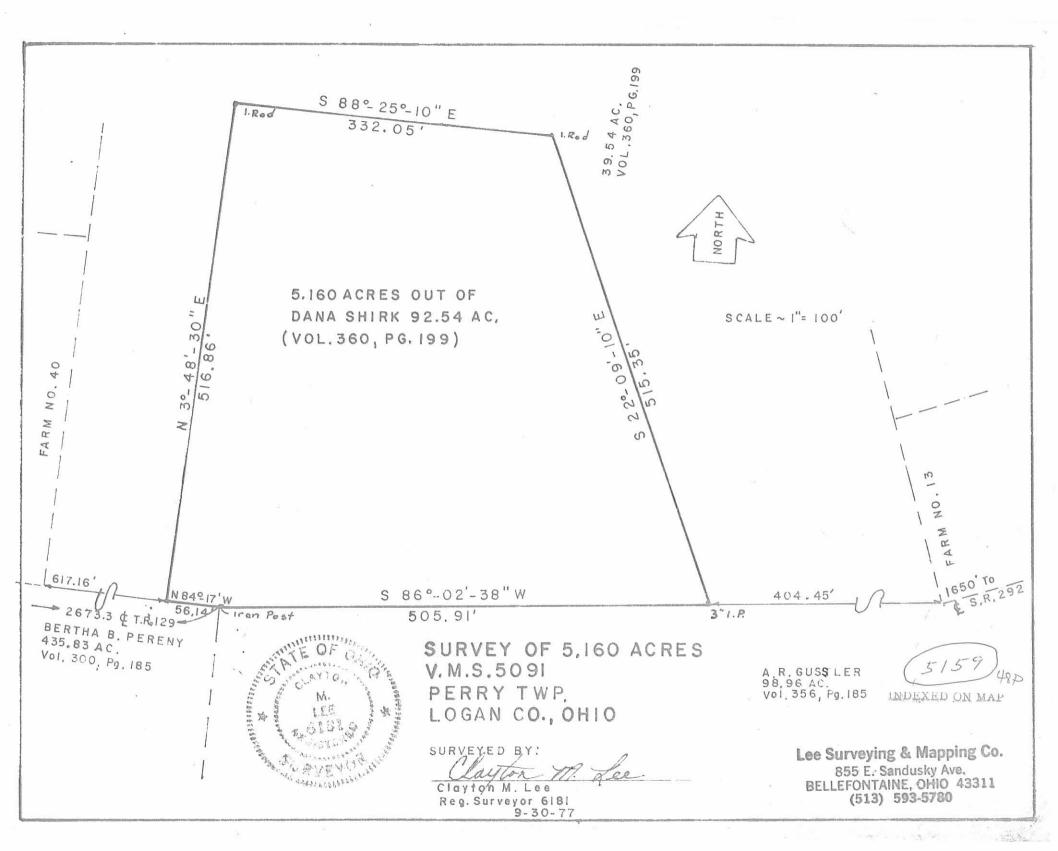
Clayton M. Lee

10-7-77

Reg Surveyor No. 6181







BEING A PART OF THE SOUTH PART OF SURVEY #5089; PART OF
THE NORTH PART OF SURVEY #5091; AND PART OF THE NORTH WEST PART
OF SURVEY #13432; UNITED STATES MILITARY LANDS; PERRY TOWNSHIP;
LOGAN COUNTY, OHIO, AND MORE PARTICULARLY DESCRIBED AS FOLLOWS;

COMMMECING AT A RAILORAD SPIKE IN THE INTERSECTION OF COUNTY ROAD #2, AND STATE ROUTE #292; THENCE SOUTH 170-50'-00" EAST, ALONG CENTERLINE OF STATE ROUTE #292: A DISTANCE OF 1917.50 FEET TO A RAILROAD SPIKE; THENCE SOUTH 85°-55'-00" EAST, ALONG THE SOUTH LINES OF ROY CLAPSADDLE et ux, M. E. CEVAN et al, A DISTANCE OF 2286.40 FEET TO A WOOD POST; THENCE SOUTH 060-58'-00" WEST, ALONG THE WEST LINE OF RALPH T. AKEY et ux, A DISTANCE OF 2489.22 FEET TO A WOOD POST; THENCE NORTH 840-17'-00" WEST, ALONG THE NORTH LINE OF R. T. AKEY et ux, A DISTANCE OF 1175.00 FEET TO A RAILROAD SPIKE IN CENTER OF SAID STATE ROUTE #292. THENCE SOUTH 170-50'-00" EAST, ALONG CENTERLINE OF SAID STATE ROUTE #292, A DISTANCE OF 33.30 FEET TO A NAIL; THENCE NORTH 840-17'-00" WEST, ALONG THE NORTH LINE OF R. T. AKEY, et ux, A DISTANCE OF 1521.80 FEET TO A STEEL FENCE POST; THENCE SOUTH 050-43'-00" WEST, ALONG THE WEST LINE OF R. T. AKEY, et ux, A DISTANCE OF 890.50 FEET TO A WOOD POST; THENCE NORTH 840-17'-00" WEST, ALONG THE NORTH LINE OF B. B. PERENY, A DISTANCE OF 1540.60 FEET TO A WOOD POST; THENCE NORTH 050-43'-00" EAST, ALONG THE EAST LINE OF B. B. PERENY, A DISTANCE OF 1573.90 FEET TO A WOOD POST; THENCE NORTH 840-17'-00" WEST, ALONG THE NORTH LINE OF B. B. PERENY, AND L. LYTLE, A DISTANCE OF 2673.30


5159 49 D-1

FEET TO A RAILROAD SPIKE IN CENTER OF TOWNSHIP ROAD, #129: THENCE NORTH 40°-54'-00" EAST, ALONG CENTER OF SAID TOWNSHIP ROAD #129. A DISTANCE OF 533.15 FEET TO A NAIL; THENCE NORTH 07°-11'-00" EAST, ALONG CENTER OF SAID TOWNSHIP ROAD #129. A DISTANCE OF 1240.20 FEET TO A NAIL: THENCE NORTH 020-24'-00" WEST, ALONG CENTER OF SAID TOWNSHIP ROAD #129. A DISTANCE OF 192.50 FEET TO A NAIL: THENCE SOUTH 85°-54'-00" EAST, ALONG A CEMETERY, A DISTANCE OF 73.25 FEET TO A WOOD POST; THENCE NORTH 00°-55'-00" EAST, ALONG A FENCE LINE OF SAID CEMETERY, A DISTANCE OF 78.10 FEET TO A WOOD POST; THENCE SOUTH 850-27'-00" EAST, ALONG THE SOUTH LINE OF J. F. ELLIOTT et ux. A DISTANCE OF 1767.15 FEET TO AN IRON PIPE; THENCE NORTH 080-34'-00" EAST, ALONG THE EAST LINE OF J. F. ELLIOTT, A DISTANCE OF 1633.20 FEET TO A RAILROAD SPIKE IN COUNTY ROAD #2: THENCE SOUTH 81 -23'-00" EAST, ALONG CENTER OF SAID COUNTY ROAD #2, A DISTANCE OF 1675.70 FEET TO THE PLACE OF BEGINNING.

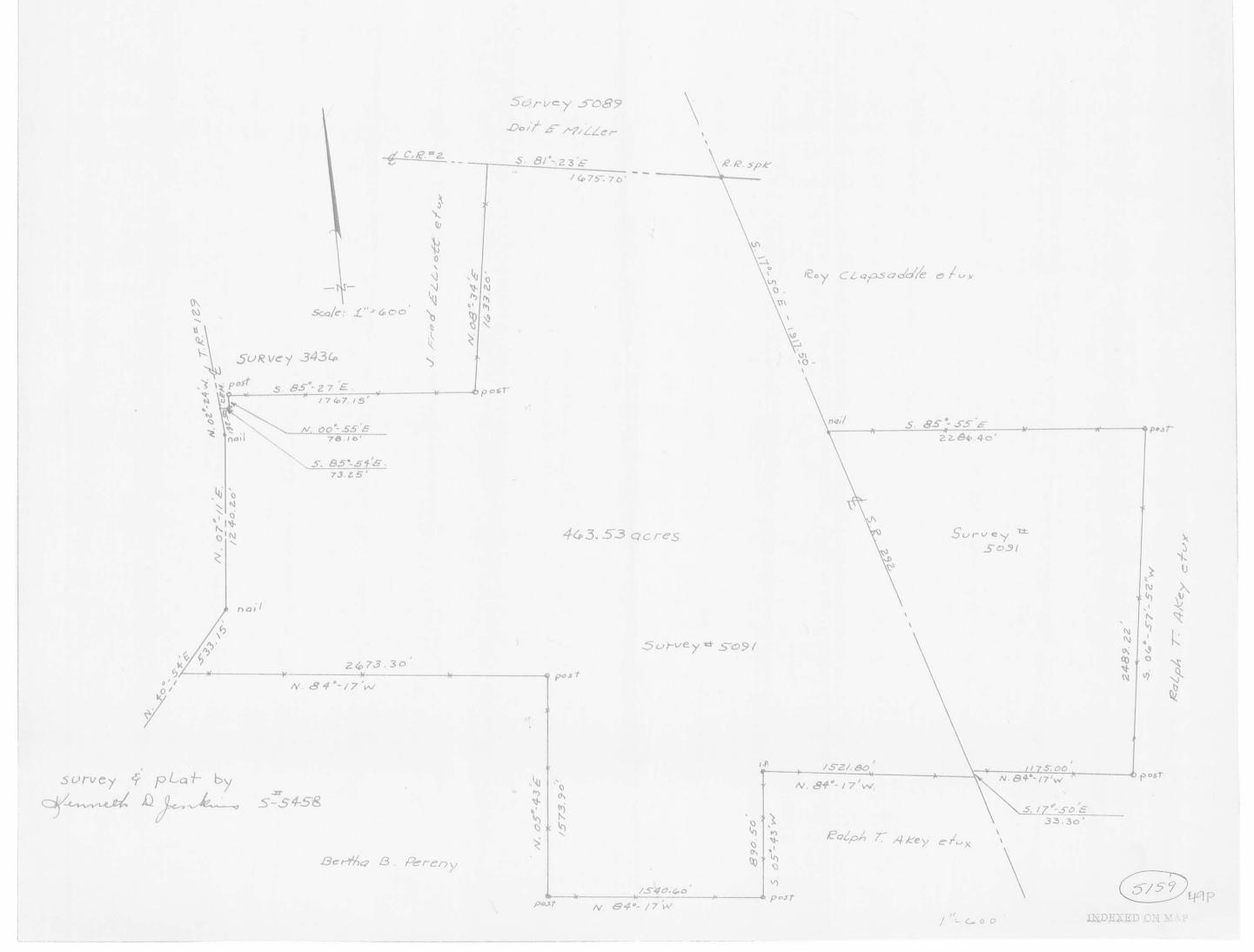
THE SAME CONTAINING 463.53 ACRES OF LAND, MORE OR LESS, AND SUBJECT TO ALL LEGAL HIGHWAYS AND EASEMENTS OF RECORD.

SURVEYED BY KENNETH D. JENKINS, REGISTERED SURVEYOR #5458

SEPTEMVER 1, 1972



Hennest Dfales



Recieved 11-17-89 0K.



### Lee Surveying and Mapping Co.



Farm Surveys . Lot Surveys . Topography . Subdivisions . Construction Layout

143 EAST COLUMBUS AVENUE BELLEFONTAINE, OHIO 43311 (513) 593-7335 (513) 593-5780 CLAYTON M. LEE, P.S. JEFFREY I. LEE, P.S.

#### McNAMEE (1.022 ACRES)

Lying in V.M.S. 5091, Perry, Township, Logan County, Ohio.

Being out of that 7.96 acre tract in the name of McNamee as deeded in O.R. 16, Page 774, Exhibit 'D', of the Logan County Records of Deeds and being more particularly described as follows:

Beginning at a 'PK' spike set on the center-line of State Route 292, marking the northwest corner of the said 7.96 acres and also being the southwest corner of the Lausecker 23.94 acre tract (Volume 404, Page 263, Tract 3).

THENCE, with the line between said 7.96 acres and the said 23.94 acres, N 72°-10° E, a distance of 296.67 feet to a  $\frac{1}{2}$ ° iron rod (set).

THENCE, S 17°-50° E, a distance of 150.00 feet to a  $\frac{1}{2}$ " iron rod (set).

THENCE, S 72°-10' W, a distance of 296.67 feet to a 'PK' spike set on the center-line of State Route 292.

THENCE, with said center-line, N  $17^{\circ}-50^{\circ}$  W, a distance of 150.00 feet to the point of beginning.

Containing 1.022 acres.

This description prepared from an actual field survey.

Basis for bearings: Center-line State Route 292 = N 17°-10' W.

Prepared by:

Clayton M. Lee

Registered Professional Surveyor No. 6181

November 1, 1989

REV. 11-17-89

INDEXED ON MAP 5759 500

5.01140 100.00 mg SCALE - 1"=100"
1 /2" 1204 ROD (SET)

> SURVEY OF 1.022 ACRE TRACT OUT OF THE M.L. MCHAMEE 7.96 ACRES (O.R.16, PG.774, EXHIB:D') V.M.S. 5091, PERRY TWP, LOGAN COUNTY, WHIO

> > JEFFE 1. LEE
> >
> > REG. SURVEYOR 6359
> >
> > NOV. 1, 1983
> >
> > REV. 11-17-88

INDEXED ON MAP 57159 50P



110 South Main Street Urbana, Ohio 43078 (937) 653-6508



#### **LEGAL DESCRIPTION FOR NEILL'S 7.364 ACRE TRACT**

Being situate in the State of Ohio, County of Logan, Township of Perry, and being a part of Virginia Military Survey 5091, and being more particularly described as follows:

Beginning for reference at a 5/8" diameter iron bar found at the intersection of the centerlines of County Road 2 (60' right-of-way) and State Route 292 (60' right-of-way);

thence with the centerline of State Route 292, S-19°38′45″-E, 2962.59′(feet) to a Mag Nail found at the Southeast corner of an 87.38 acre tract conveyed to Robert L. Neill, Trustee, by deed recorded in Official Record 1199, Page 534, Tract 1, of which the herein described parcel is a part of, also being at the Northeast corner of a 3.000 acre tract conveyed to Carl Jeffrey Rosebrook by deed recorded in Official Record 1139, Page 556, of the Logan County Records;

thence with the South line of the 87.38 acre tract and the North line of the 3.000 acre tract, and with a North line of a 10.040 acre tract conveyed to R & D Neill, LTD, by deed recorded in Official Record 873, Page 300, Tract 2, S-70°27′18″-W, 1648.74′(feet) to a 3.5″ diameter Steel post found, passing for reference a 5/8″ diameter iron bar found at the Northwest corner of the 3.000 acre tract at 706.79′(feet);

thence with another North line of the 10.040 acre tract, and with the South line of a 5.160 acre tract conveyed to R & D Neill, LTD, by deed recorded in Official Record 748, Page 559, S-87°36′02″-W, 868.96′(feet) to a 3.5″ diameter Steel Post found at the Northeast corner of a 43.417 acre tract conveyed to Brad Allen & Michael David Horton by deed recorded in Official Record 1129, Page 43, passing for reference a ½″ diameter iron bar found at the Southeast corner of the 5.160 acre tract at 363.05′(feet);

thence with the North line of Horton's tract and the South line of the 5.160 acre tract, N-87°49′59″-W, 56.14′(feet) to an iron bar set, replacing a disturbed iron bar found, at the **PRINCIPLE PLACE OF BEGINNING** for the tract hereinafter described, also being at the Southwest corner of the 5.160 acre tract;

thence continuing with the North line of Horton's tract, N-87°49'59"-W, 628.21'(feet) to an iron bar set at the Southeast corner of a 15.13 acre tract conveyed to Brad Allen & Michael David Horton by deed recorded in Official Record 1125, Page 587;

thence with the East line of Horton's tract and with the East line of an 8.02 acre tract conveyed to William & Gail Meddles (T.O.D. to Emily Robinson) by deed recorded in Official Record 1055, Page 689, Parcel Two, N-6°58′15″-E, 518.90′(feet) to an iron bar set;

thence S-87°44′13″-E, 613.75′(feet) to an iron bar set, replacing a disturbed iron bar found, at the Northwest corner of aforementioned Neill's 5.160 acre tract;

thence with the West line of the 5.160 acre tract, S-5°22′58″-W, 516.86′(feet) to the place of beginning.

Containing 7.364 acres but being subject to the rights of all legal highways and all easements of record.

Being a part of an 87.38 acre tract conveyed to Robert L. Neill, Trustee, by deed recorded in Official Record 1199, Page 534, Tract 1, of the Logan County Records.

The herein described tract is to be attached to an adjoining parcel and is not to be used as a separate and independent tract.

The foregoing description prepared by and in accordance with a survey by William D. Edwards, Professional Surveyor No. 7574, October 17, 2018. All iron bars set are 5/8"x30" iron re-bar with a yellow plastic cap stamped "EDWARDS PS 7574". Bearings are based on the centerline of State Route 292 per an assumed bearing of S-19°38'45".E.

WILLIAM DE TOTAL

William D. Edwards, P.S. 7574

INDEXED ON MAP



### 110 South Main Street Urbana, Ohio 43078 (937) 653-6508



#### **LEGAL DESCRIPTION FOR NEILL'S 3.998 ACRE TRACT**

Being situate in the State of Ohio, County of Logan, Township of Perry, and being a part of Virginia Military Survey 5091, and being more particularly described as follows:

Beginning for reference at a 5/8" diameter iron bar found at the intersection of the centerlines of County Road 2 (60' right-of-way) and State Route 292 (60' right-of-way);

thence with the centerline of State Route 292, S-19°38'45"-E, 2962.59'(feet) to a Mag Nail found at the Southeast corner of an 87.38 acre tract conveyed to Robert L. Neill, Trustee, by deed recorded in Official Record 1199, Page 534, Tract 1, of which the herein described parcel is a part of, also being at the Northeast corner of a 3.000 acre tract conveyed to Carl Jeffrey Rosebrook by deed recorded in Official Record 1139, Page 556, of the Logan County Records:

thence with the South line of the 87.38 acre tract and the North line of the 3.000 acre tract, and with a North line of a 10.040 acre tract conveyed to R & D Neill, LTD, by deed recorded in Official Record 873, Page 300, Tract 2, S-70°27′18″-W, 1648.74′(feet) to a 3.5″ diameter Steel post found at the PRINCIPLE PLACE OF BEGINNING for the tract hereinafter described, passing for reference a 5/8" diameter iron bar found at the Northwest corner of the 3.000 acre tract at 706.79'(feet);

thence with another North line of the 10.040 acre tract, S-87°36'02"-W, 363.05'(feet) to a ½" diameter iron bar found at the Southeast corner of a 5.160 acre tract conveyed to R & D Neill, LTD, by deed recorded in Official Record 748, Page 559;

thence N-20°35'46"-W, 515.35'(feet) to an iron bar set, replacing a disturbed iron bar found, at the Northeast corner of the 5.160 acre tract;

thence S-87°44'13"-E, 382.93'(feet) to an iron bar set;

thence S-19°38′45″-E, 480.03′(feet) to the place of beginning.

Containing 3.998 acres but being subject to the rights of all legal highways and all easements of record.

Being a part of an 87.38 acre tract conveyed to Robert L. Neil, Trustee, by deed recorded in Official Record 1199, Page 534, Tract 1, of the Logan County Records.

The herein described tract is to be attached to an adjoining parcel and is not to be used as a separate and independent tract.

The foregoing description prepared by and in accordance with a survey by William D. Edwards. Professional Surveyor No. 7574, October 17, 2018. All iron bars set are 5/8"x30" iron re-bar with a yellow plastic cap stamped "EDWARDS PS 7574". Bearings are based on the centerline of State Route 292 per an assumed bearing of S-19°38'45"E.

William D. Edwards, P.S. 7574

INDEXED ON MAP



INNOVATIVE IDEAS **EXCEPTIONAL DESIGN** UNMATCHED CLIENT SERVICE

#### **BROWN 7.964 ACRES**

Lying in Virginia Military Survey 5089, Perry Township, Logan County, Ohio (all records referenced herein refer to the Logan County Records of Deeds).

Being part of the Lucinda I. Brown 6.13 acre tract and all of the 7.82 acre tract as deeded and described in Official Record 1338, Page 123, Tract II and Tract I, respectively, and being more particularly described as follows:

COMMENCING at a 1/2 inch iron rebar found at the intersection of the center-lines of Ohio Route 292 and County Highway 2 (60 feet wide);

THENCE, with said center-line of County Highway 2, N 83°-24'-22" W. passing railroad spikes found at distances of 374.82 feet and 640.00 feet, a total distance of 840.04 feet to a MAG nail set at the TRUE POINT OF BEGINNING, being the northerly corner common to said 6.13 acre and 7.82 acre tracts;

THENCE, with the common line to said 6.13 acre and 7.82 acre tracts. S 06°-46-02" W, passing an iron rebar set at a distance of 30.00 feet, a total distance of 681.46 feet to an iron rebar set;

THENCE, with new division lines through said 6.13 acre tract, the following three (3) courses:

- 1. **S 44°-38'-30"** E, a distance of **87.04 feet** to an iron rebar set;
- 2. S 15°-41'-41" W, a distance of 64.94 feet to an iron rebar set; and
- 3. S 76°-06'-54" W, a distance of 61.94 feet to an iron rebar set on said common line to the 6.13 acre and 7.82 acre tracts:

THENCE, with said common line, \$ 06°-46'-02" W, a distance of 711.10 feet to an iron rebar set at the southerly corner common to said 6.13 acre and 7.82 acre tracts and on the northwesterly line of the Nicholas A. Carroll 6.97 acre tract as deeded and described in Official Record 1280, Page 880;

THENCE, with a line common to said 7.82 acre and 6.97 acre tracts. S 33°-23'-07" W, passing an iron rebar set at a distance of 263.65 feet, a total distance of 266.65 feet to a 6 inch by 6 inch wood post found at the corner common to said 7.82 acre and 6.97 acre tracts and the Walter E. Warren and Sharon R. Warren 11.57 acre tract as deeded and described in Official Record 947, Page 419;

INDEXED ON MAP

117 N Madriver St, Bellefontaine, OH 43311 | OFFICE 937.593.7335 | ONLINE WWW.DLZ.COM



#### **INNOVATIVE IDEAS EXCEPTIONAL DESIGN UNMATCHED CLIENT SERVICE**

THENCE, along the line common to said 7.82 acre and 11.57 acre tracts, N 84°-53'-56" W, passing an iron rebar set at a distance of 12.01 feet, a total distance of 80.91 feet to an iron rebar set on the southerly corner common to said 7.82 acre tract and the Lucinda I. Brown 8.15 acre tract as deeded and described in Official Record 1338, Page 123, Tract III;

THENCE, with the common line to said 7.82 acre and 8.15 acre tracts, N 06°-46'-38" E, passing an iron rebar set at a distance of 1742.99 feet, a total distance of 1772.99 feet to a MAG nail set on the center-line of said County Highway 2, being the northerly corner common to said 7.82 acre and 8.15 acre tracts;

THENCE, with said center-line, S 83°-24'-22" E, a distance of 200.04 feet to the POINT OF BEGINNING.

Containing 7.964 acres, more or less, of which 0.138 acre is within the highway right-of-way. 7.814 acres is all of said 7.82 acre tract and 0.150 acre is part of said 6.13 acre tract.

Iron rebar set, where indicated, are 30 inches in length, 5/8 inch in diameter with a plastic I.D. cap stamped "DLZ OHIO INC."

Property is subject to any and all previous easements and rights-of-way of record.

Bearings and distances, described herein, are derived from GPS observations based on Grid North, Ohio State Plane Coordinate System, North Zone, NAD83 (2011, Epoch 2010), with the center-line of County Highway 2, having a bearing of N 83°-24'-22" W. Distances are expressed in U.S. Survey Feet. All other measurements are from angles and distances measured in a field survey by DLZ Ohio, Inc. on December 28, 2020.

Description prepared by:

Professional Surveyor No. 8533

December 29, 2020

2021-2171.00

117 N Madriver St, Bellefontaine, OH 43311 | OFFICE 937.593.7335 | ONLINE WWW.DLZ.COM

DANIELA. NEER





ARCHITECTURE • ENGINEERING • PLANNING

INNOVATIVE IDEAS **EXCEPTIONAL DESIGN UNMATCHED CLIENT SERVICE** 

#### **BROWN 5.983 ACRES**

Lying in Virginia Military Survey 5089, Perry Township, Logan County, Ohio (all records referenced herein refer to the Logan County Records of Deeds).

Being part of the Lucinda I. Brown 6.13 acre tract as deeded and described in Official Record 1338, Page 123, Tract II and being more particularly described as follows:

COMMENCING at a 1/2 inch iron rebar found at the intersection of the center-lines of Ohio Route 292 and County Highway 2 (60 feet wide);

THENCE, with said center-line of County Highway 2, N 83°-24'-22" W, passing a railroad spike found at a distance of 374.82 feet, a total distance of 640.00 feet to a railroad spike found at the TRUE POINT OF BEGINNING, being the northerly corner common to said 6.13 acre tract and the Wesley R. Hatfield and Eileen S. Hatfield 5.29 acre tract as deeded and described in Official Record 577, Page 153;

THENCE, with the common line to said 6.13 acre and 5.29 acre tracts, S 06°-44-07" W, a distance of 1133.05 feet to a 5/8 inch iron rebar found at the southerly corner common to said tracts and being on the northwesterly line of the Frank E. Wolf and Beverly A. Wolf 6.99 acre tract as deeded and described in Official Record 202, Page 828;

THENCE, with the southerly line of said 6.13 acre tract and northerly lines of said 6.99 acre tract and the Nicholas A. Carroll 6.97 acre tract as deeded and described in Official Record 1280, Page 880, \$ 33°-23'-07" W, a distance of 447.88 feet to an iron rebar set at the southerly corner common to said 6.13 acre tract and the Lucinda I. Brown 7.82 acre tract as deeded and described in Official Record 1338, Page 123, Tract I;

THENCE, with the line common to said 6.13 acre and 7.82 acre tracts, N 06°-46'-02" E, a distance of 711.10 feet to an iron rebar set;

THENCE, with new division lines through said 6.13 acre tract, the following three courses:

- 1. N 76°-06'-54" E, a distance of 61.94 feet to an iron rebar set;
- 2. N 15°-41'-41" E, a distance of 64.94 feet to an iron rebar set; and
- 3. N 44°-38'-30" W, a distance of 87.04 feet to an iron rebar set on said common line to the 6.13 acre and 7.82 acre tracts;



117 N Madriver St, Bellefontaine, OH 43311 | OFFICE 937.593.7335 | ONLINE WWW.DLZ.COM



#### INNOVATIVE IDEAS **EXCEPTIONAL DESIGN** UNMATCHED CLIENT SERVICE

THENCE, with the common line to said 6.13 acre and 7.82 acre tracts, N 06°-46'-02" E, passing an iron rebar set at a distance of 651.46 feet, a total distance of 681.46 feet to a MAG nail set on the center-line of said County Highway 2, being the northerly corner common to said 6.13 acre and 7.82 acre tracts;

THENCE, with said center-line, S 83°-24'-22" E, a distance of 200.04 feet to the POINT OF BEGINNING.

Containing 5.983 acres, more or less, of which 0.138 acre is within the highway right-of-way.

Iron rebar set, where indicated, are 30 inches in length, 5/8 inch in diameter with a plastic I.D. cap stamped "DLZ OHIO INC."

Property is subject to any and all previous easements and rights-of-way of record.

Bearings and distances, described herein, are derived from GPS observations based on Grid North, Ohio State Plane Coordinate System, North Zone, NAD83 (2011, Epoch 2010), with the center-line of County Highway 2, having a bearing of N 83°-24'-22" W. Distances are expressed in U.S. Survey Feet. All other measurements are from angles and distances measured in a field survey by DLZ Ohio, Inc. on December 28, 2020.

Description prepared by:

Daniel A. Neer

Professional Surveyor No. 8533

December 29, 2020

2021-2171.00

INDEXED ON MAP



DANIEL A. NEER S-8533

