RECID 10-13-95 SM OK V

LESLIE H. GEESLIN REGISTERED SURVEYOR 5248 P. O. BOX 274 RUSHSYLVANIA, OHIO 43347 TELEPHONE: (513) 468-2793

JONES SURVEY

October 11, 1995

The following described real estate situated in the State of Ohio, County of Logan, Township of Rushcreek, being part of Virginia Military Survey 9909 in the Village of Rushsylvania and more particularly described as follows:

Beginning at a p. k. nail found in the centerline of Mill Street (S. R. 274) at the northeast corner of M. Esther Jones' 0.807 acre tract as described in O. R. Vol. 167 Page 156.

Thence with said centerline of Mill Street N. 82° 45' 00" E. 25.00 feet to a p. k. nail set.

Thence S. 7° 01' 40" E. 313.71 feet to a 5/8 inch iron bar set in the north line of Gary J. Simmons' 5.00 acre tract as described in O. R. Vol. 64 Page 998, passing a 5/8 inch iron bar set at 25.00 feet.

Thence with said north line S. 82° 30' 23" W. 25.00 feet to a 5/8 inch iron bar found at the southeast corner of said Jones tract.

Thence with said Jones' east line N. 7° 01' 40" W. 313.82 feet to the place of beginning , passing a 5/8 inch iron bar set at 288.82 feet.

Containing 0.180 acre more or less.


The above described 0.180 acre tract being part of Mary O. Crisler's 2.00 acre tract as described in O. R. Vol. 88 Page 60³.

Bearings are based on an assumed bearing (N. $82^{\circ} 45' 00'' E$.) for the centerline of Mill Street in this field survey by Leslie H. Geeslin on October 11, 1995.

The above described 0.180 acre tract having 0.014 acre in the right of way of Mill Street.



RECID 10-13-95 SWY OK ~



1

LESLIE H. GEESLIN REGISTERED SURVEYOR NO. 5248 P. O. BOX 274 RUSHSYLVANIA, OHIO 43347

TELEPHONE: (513) 468-2793

CRISLER SURVEY

October, 1983

TRACT 1

The following described real estate situated in the State of Ohio, County of Logan, Township of Rushcreek, being part of Virginia Military Survey 9909 in the Village of Rushsylvania and more particularly described as follows:

Beginning at a cap and nail in the centerline of State Route 274 at Station 348 plus 31.19 as shown on page 79 of Field Book 559; thence with said centerline N. 82° 45' E. 415.00 feet to a cap & nail; thence S. 7° 01' 40" E. 314.30 feet to an iron bar, passing an iron bar at 25.00 feet; thence S. 82° 30' 23" W. 415.00 feet to an iron bar in the east line of Alexander Andreoff's 3.98 acre tract; thence with said east line and the east line of Ohio Gas & Appliance Co. N. 7° 01' 40" W. 316.07 feet to the place of beginning.

Containing 3.00 acres more or less.

1

INDEXED ON MAP

LESLIE H. GEESLIN REGISTERED SURVEYOR NO. 5248 P.O. BOX 274 RUSHSYLVANIA. OHIO 43347 TELEPHONE: (513) 468-2793 CRISLER SURVEY October, 1983 Tract 2

The following described real estate situated in the State of Ohio, County of Logan, Township of Rushcreek, being part of Virginia Military Survey 9909 in the Village of Rushsylvania and more particularly described as follows:

Beginning at an iron bar at Station 355 plus 25 in the centerline of State Route 274 as shown on page 79 of Field Book 559; thence S. 7° 02' 15" E. 313.13 feet to an iron bar; thence S. 82° 30' 23" W. 278.18 feet to an iron bar; thence N. 7° 01' 40" W. 314.30 feet to a cap & nail in the centerline of S. R. 274, passing an iron bar at 289.30 feet; thence with said centerline N. 82° 45' E. 278.11 feet to the place of beginning.

Containing 2.00 acres more or less.

20-2

INDEXED ON MAP

LESLIE H. GEESLIN REGISTERED SURVEYOR NO. 5248 P. O. BOX 274 RUSHSYLVANIA. OHIO 43347

TELEPHONE: (513) 468-2793

CRISLER SURVEY

October, 1983

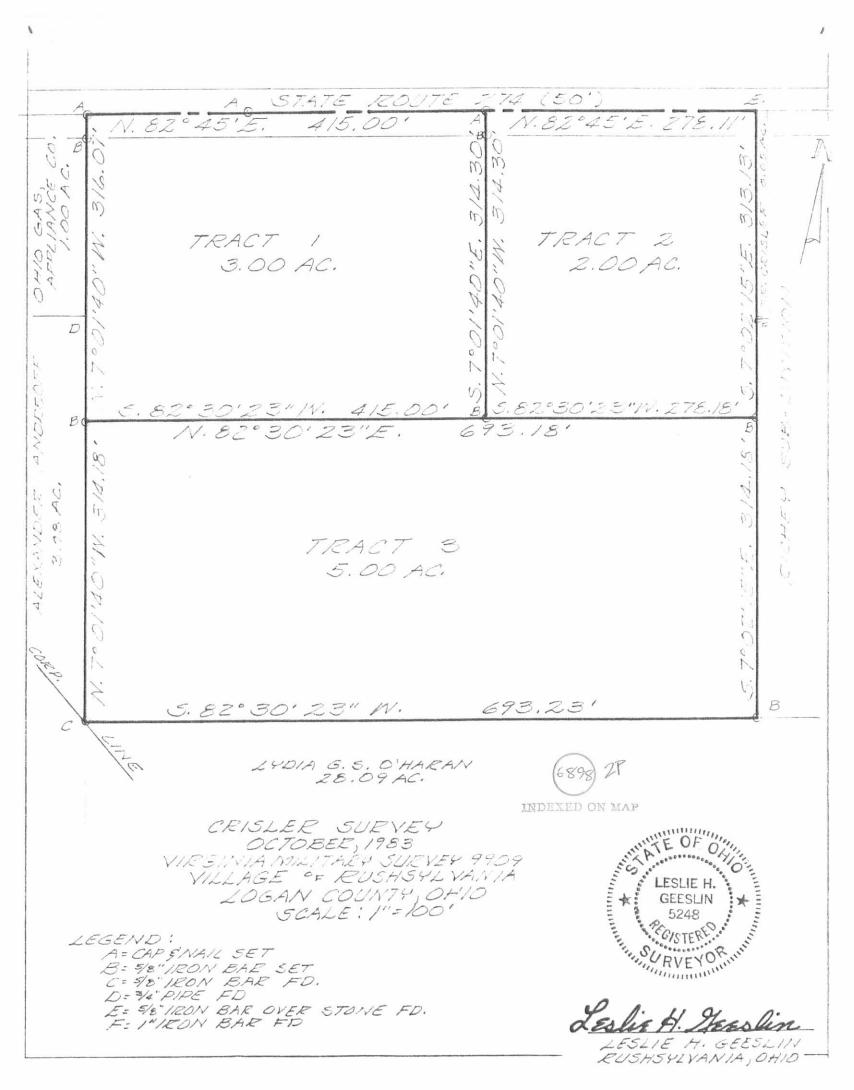
Tract 3

The following described real estate situated in the State of Ohio, County of Logan, Township of Rushcreek, being part of Virginia Military Survey 9909 in the Village of Rushsylvania and more particularly described as follows:

Beginning at an iron bar at the southwest corner of Richey Sub-Division in the north line of Lydia O'Haran's 28.09 acre tract; thence with said O'Haran's north line S. 82° 30' 23" W. 693.23 feet to an iron bar in the east line of Alexander Andreoff's 3.98 acre tract; thence with said Andreoff's east line N. 7° 01' 40" W. 314.18 feet to an iron bar; thence N. 82° 30' 23" E. 693.18 feet to an iron bar in the west line of Richey Sub-Division; thence with said west line S. 7° 02' 15" E. 314.18 feet to the place of beginning.

Containing 5.00 acres more or less.

INDEXED ON MAR



LESLIE H. GEESLIN

P. O. BOX 274

RUSHSYLVANIA, OHIO 43347

TELEPHONE: (513) 468-2793

JONES SURVEY

August 13,1992

The following described real estate situated in the State of Ohio, County of Logan, Township of Rushcreek, being part of Virginia Military Survey 9909, in the Viliage of Rushsylvania and more particularly described as follows:

Beginning at a cap and nail found in the centerline of State Route 274 at the northeast corner of Kenneth W. Birt's 3.00 acre tract as described in D. B. Vol. 402 Page 222.

Thence with said centerline N. 82° 45' 00" E. 112.00 feet to a cap and nail set.

Thence S. 7° 01' 40" E. 313.82 feet to a 5/8 inch iron bar set in the north line of Gary J. Simmons' 5.00 acre tract as described in O. R. Vol. 64 page 999, passing a 5/8 inch iron bar set at 25.00 feet.

Thence with said Simmons' north line S. 82° 30 23" W. 112.00 feet to a 5/8 inch iron bar found at said Birt's southeast corner.

Thence with said Birt's east line S. 7° 01' 40" W. 314.30 feet to the place of beginning, passing a 5/8 inch iron bar found at 289.30 feet.

Containing 0.807 acre more or less of which 0.064 acre is in the right-of-way of State Route 274.

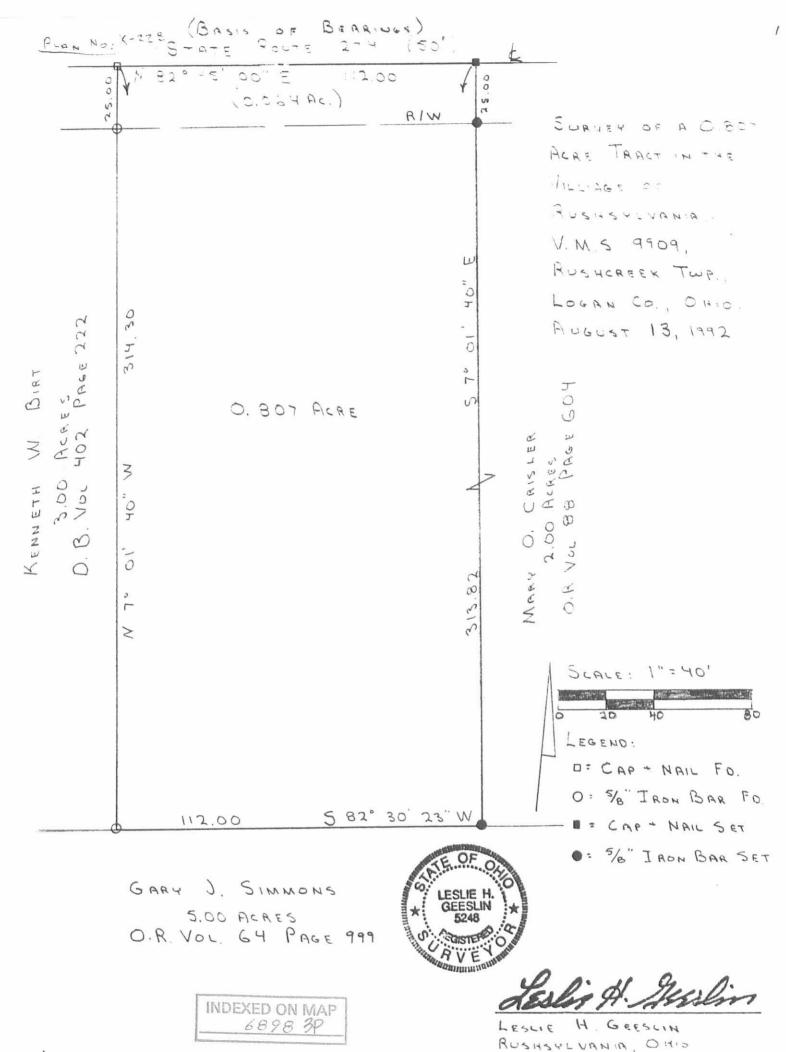
The above described 0.807 acre tract being on the west side of Mary O. Cristler's 2.00 acre tract as described in O. R. Vol. 88 Page 604

Bearings are based on an assumed bearing for the centerline of State Route 274 (N. 82° 45' 00" W.) as established from Plan X-22B in this field survey by Leslie H. Geeslin, Reg. Surveyor No. 5248 on August 13, 1992.





Leslis H. Geslin



(D.L.G.)