## LAKERIDGE ISLAND DESCRIPTION

The fellowing described real estate situated in the Tewnship of Stekes and Washington, County of Legan, State of Ohie and being a part of Virginia Military Surveys No. 9968 and 12276 (Note: The division line between V. M. S. 9968 and 12276 has not been definately located on this Island, therefore mordivision line is established by this description), said real estate being more particularly described as follows:

Beginning at the south end of said Lakeridge Island at Station No. 49 + 35 in the conterline of S. R. No. 368 as shown on Plan L-28 (Legan County Engineers Office) and recorded in Deed Volume 145 Page 232-234 (3-18-1932). Said Station No. 49 + 35 being the division point between the Lands of the State of Ohio and Lakeridge Island;

Thence S. 40° 57.6' W. 42.50 feet to a point on the shereline of Indian Lake; Thence with said shereline, N. 54° 05.7' W. 93.30 feet to the southeast corner of Let No. 1 of Welf's First Subdivison as recorded;

Thence with the east line of Let No. 1, N. 12° 56.7' W. 98.00 fest to the northeast corner to said Let No. 1 and in the south line of T. R. No. 292;

Thence with the south line of T. R. No. 292, N. 77° 03.3' E. 8.50 feet to a point in the west right of way line of S. R. No. 368;

Thence with the west right of way line of S. R. No. 368 on a chord, N. 13°-28.3' W. 50.00 feet to an iron pipe found in the morth line of T. R. No. 292;

Thence with the morth and east lines of T. R. No. 292 the following courses and distances, S. 77° 03.3° W. 90.04 feet to am iron pipe, the P. C. of a curve to the Left;

Thence with the chord of said curve, S. 64° 38.3' W. 148.77 feet to an iron pipe, the P. C. C. of a curve to the Right;

Thence with the cherd of said eurve, N. 89° 42.3' W. 184.47 feet to an irea pipe, the P. C. C. of a curve to the Right;

Thence with the cherd of said curve, N. 19° 01.5' W. 31.35 feet to an iron pipe, the P. C. C. of a curve to the Left;

Thence with the chord of said curve, N. 8° 27.8' W. 417.02 foot to an iron pipe at the P. T. of said curve;

Thence on a tangent, N. 18° 23.1' W. 75.00 feet to an iron pipe at the P. C. of a curve to the Left;

Thence with the shord of said curve, N. 26° 00.0' W. 418.99 feet to an iron bar at the southeast corner to Thomas R. Hagedorn, Trustee's present 1.03 Acre tract;

(532) ID-I

Thence with the east line of said 1.03 Acre tract, N. 20° 21.5' W. 213.30 feet to iron bar at the mortheast corner of said 1.03 Acre tract;

Thence with the morth line of said 1.03 Acre tract, S. 59° 09.5' W. 234.00 feet to the shoreline of Indian Lake, passing through iron bars at 51.00 feet and 216.00 feet;

Thence with the meanderings of existing shereline of Indian Lake in a merthwesterly, mertherthy, southerly, easterly and mertheasterly direction to the southwest corner to Lot No. 40 of Lakeridge Subdivision No. 2 as recorded;

Thence with the south line of Lot No. 40, S. 70° 24' E. 55.50 feet to an iron bar in the west right of way line of S. R. No. 368, passing through an iron bar at 24.25 feet;

Thence with the west right of way line of S. R. No. 368 a chord bearing and d distance of S. 16° 12.9' W. 30.58 feet to a right of way monument at P. C. Station 88 + 82.74;

Thence with the line of P. C. Station 88 + 82.74, S. 76° 02.3' E. 44.86 feet te an iron bar at the morthwest corner to Let No. 1 of Lakeridge Subdivision No. 1 as recorded;

Thence with the west line of Let Ne. 1 and the east right of way line of S. R. Ne. 368, S.  $14^{\circ}$  05' W. 75.30 feet to an irem bar at the southwest corner to Let Ne. 1;

Thense with the south line of Let Ne. 1, S. 70°- 10' E. 94.10 feet to the shereline of India a Lake;

Thence with the said shereline of Indian "ake following the meanderings thereof in a southerly and southwesterly direction to a point on the shereline at the division line of said Lakeridge Island and the Lands of the State of Ohio;

Thence with the said division line, S. 40° 57.6' W. 60.00 feet to the place of beginning, containing 78.07 Acres, more or less.

Except from the above described tract, a parcel of 0,254 Acres in the name of Leonard E. Dichl etux (Deed Volume 382 Page 163(3-26-1979) and a tract of 0.39 Acres in the name of Leonard E. Dichl etux (Deed Volume 380 Page 435 (11-27-1978) for a teatal of 0.644 Acres. Leaving after said exceptions 77.426 Acres, more or less.

Noto: The line between Stekes and Washington Townships has not been established by this survey, therefore there will be 66.386 Acres in Stekes Township and 11.04 Acres in Washington Township.

6832 1D2

INDEXED ON MA

(2)

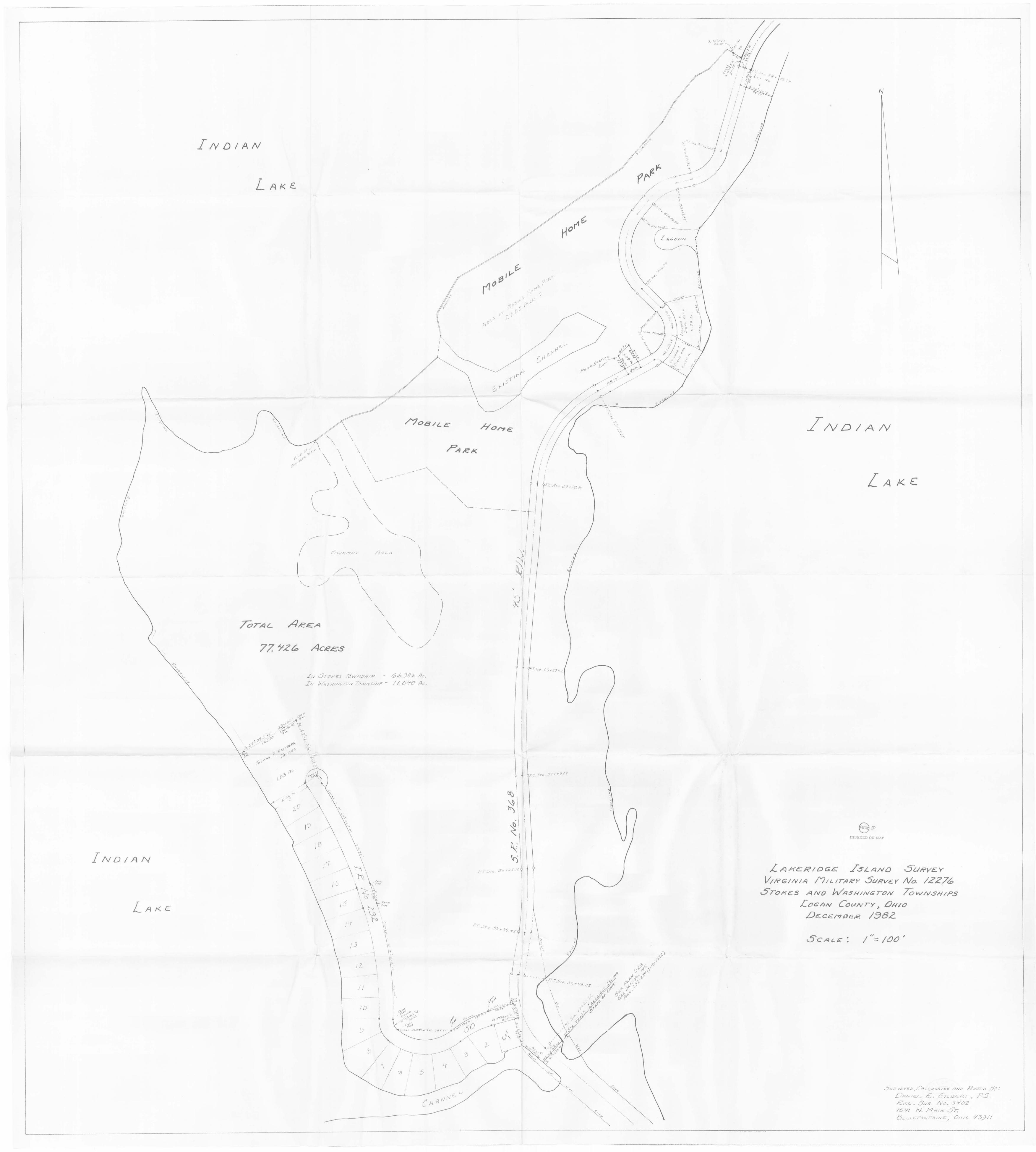
Said tract subject to all Easements and Rights of way of record.

I hereby certify that this is a true and accurate description of said tract as surveyed and calculated by me in December 1982.

Daniel E. Gilbert, P.S. Reg. Sur. Ne. 5402 1041 N. Main St. Bellefentaine, Ohie 43311

10-3 6832

INDEXED ON MAP



WOLF SURVEY V.M.S. 12276 - V.M.S. 9968 LAKE RIDGE ISLAND STOKES TOWNSHIP LOGAN COUNTY, OHIO

ъ. <sup>4</sup>

September, 1972

The following described real estate situated in Stokes Township, Logan County, Ohio and being part of Virginia Military Survey 12276 and Virginia Military Survey 9968 and being more particularly described as follows:

Beginning at an iron pipe in the west line of State Route 368 at the southeast corner of Lot No. 40 of Lakeridge Subdivision No. 2 as shown in Logan County Recorders Plat Book 4, Volume D, Page 49; thence with the west line of said State Route 368, being a curve to the left, a chord bearing S. 16°13' W. 30.58 feet to a concrete right of way monument at P.C. Sta. 88+82.74 as shown on Logan County Engineer Plan L-28; thence S. 76°02' E. 22.41 feet to a railroad spike in the center of said road; thence with the centerline of said State Route 368 S. 14°05' W. 73.0 feet; thence with the south line of Lot No. 1 of Lakeridge Subdivision No. 1 as shown in Logan County Recorders Plat Book 4, Volume D, Page 43, S. 70°10' E. 116.6 feet to the shoreline of Indian Lake; thence with said shoreline the following twentyeight courses, S. 16°26' W. 150.3 feet; thence S. 22°43' W. 82.9 feet; thence S. 36°13' W. 178.2 feet; thence S. 34°10' W. 65.3 feet; thence S. 41°21' W. 60.0 feet; thence S. 2°09' W. 84.0 feet; thence S. 11°20' E. 18.0 feet; thence S. 0°34' E. 90.8 feet; thence S. 13°33' E. 128.1 feet; thence S. 3°31' W. 74.0 feet; thence S. 7°18' W. 32.7 feet; thence S. 32°40' W. 103.0 feet; thence S. 43°02' W. 37.6 feet; thence S. 58°43' W. 62.6 feet; thence S. 39°24' W. 53.4 feet; thence S. 73°38' W. 20.0 feet; thence INDEXED ON MAP

683220-1

Wolf Survey: Page 2

N. 58°53' W. 51.7 feet; thence S. 83°56' W. 67.2 feet; thence S. 83°10' W. 81.7 feet; thence S. 52°32' W. 81.1 feet; thence S. 28°35' W. 56.5 feet; thence S. 4°59' W. 45.2 feet; thence S. 45°02' E. 38.2 feet; thence S. 86°52' E. 33.4 feet to an iron bar; thence S. 10°43' E. 27.3 feet; thence S. 1°54' W. 38.4 feet; thence S. 17°52' E. 60.5 feet; thence S. 58°13' E. 16.1 feet; thence N. 83°02' W. 191.7 feet to a railroad spike in the center of said State Route 368 at P. C. Sta. 69+70.81, passing an iron bar at 28.0 feet; thence S. 87°20' W. 657.8 feet to the shoreline of Indian Lake, passing an iron pipe at 609.3 feet; thence with the shoreline of Indian Lake the following twenty courses, N. 24°50' W. 138.5 feet; thence N. 11°02' E. 127.1 feet; thence N. 63°41' E. 61.3 feet; thence S. 66°56' E. 17.1 feet; thence N. 69°54' E. 24.9 feet; thence N. 49°58' E. 138.4 feet; thence N. 47°33' E. 153.2 feet; thence N. 8°20' E. 74.5 feet; thence N. 11°20' W. 64.5 feet; thence N. 1°42' E. 16.2 feet; thence N. 29°40' E. 146.9 feet; thence N. 61°17' E. 192.6 feet; thence N. 55°25' E. 498.1 feet; thence N. 36°31' E. 59.5 feet; thence N. 42°35' E. 159.3 feet; thence N. 30°19' E. 76.2 feet; thence N. 40°31' E. 125.0 feet; thence N. 62°13' E. 53.8 feet; thence N. 42°48' E. 50.0 feet; thence N. 43°50' E. 41.4 feet to the southwest corner of said lot No. 40; thence with the south line of said lot S. 70°24' E. 55.5 feet to the place of beginning, passing an iron pipe at 24.2 feet.

Containing 24.11 acres more or less.

Excepting 0.25 of an acre deeded by Uma Clark Wolf to John W. Helfrich and recorded in Deed Volume 295 Page 212.

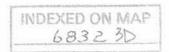


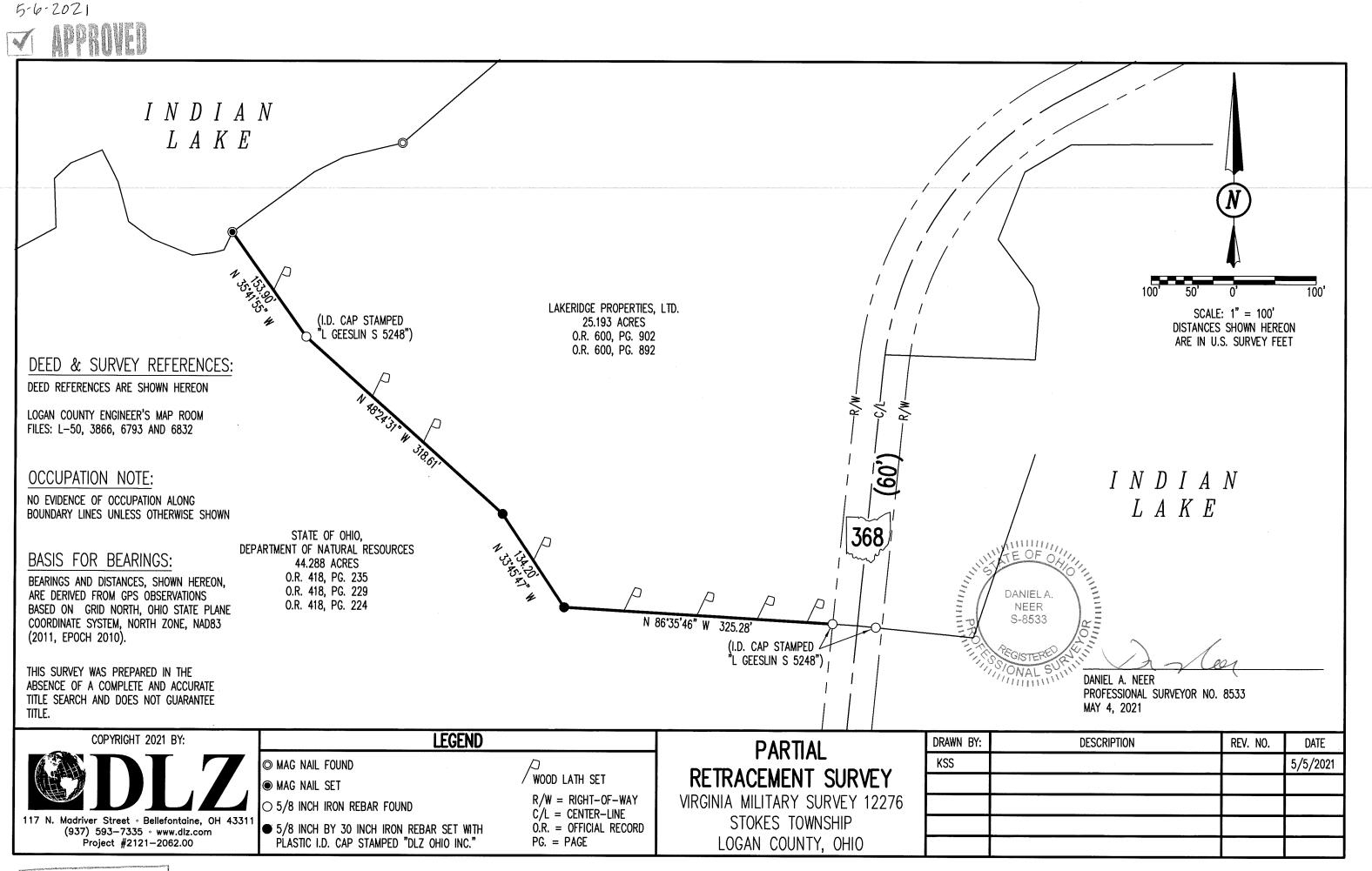
WOLF SURVEY V.M.S. 9968 STOKES TOWNSHIP August 11, 1977

The following described real estate situated in Stokes Township, Logan County, Ohio and being part of Virginia Military Survey 9968 and more particularly described as follows:

Beginning at a railroad spike in the center of State Route No.368 at the southeast corner of Roger C. O'Donnell's 0.29 acre tract, said spike being Station 98 + 73.6 as shown on Logan County Engineers Plan L-28; thence with the centerline of said S. R. 368 S.23° 02'E. 110.0 feet to a nail at P.T. Station 97 + 63.6; thence continuing with said centerline, being a curve to the right, a chord bearing S.19° 44'E. 33.0 feet to a railroad spike at the northeast corner of Jane C. Hagedorn's 0.44 acre tract; thence with the north line of said tract S.77° 16'W. 120.0 feet to the shoreline of Indian Lake, passing an iron bar at 22.6 feet and at 106.9 feet; thence with the shoreline of Indian Lake northwesterly 122 feet to the southeast corner of said Roger C. O'Donnell's 0.29 acre tract; thence with said O'Donnell's south line N.66° 33'E. 140.0 feet to the place of beginning, passing an iron pipe at 13 feet and 115 feet.

Containing 0.39 of an acre more or less.





and the second	0.0000000000000000000000000000000000000	NORDOWN SECOND	Conversion of the second
INDEXE	:D (	) N N	MAP
6	83.	2-	and the second second second